

Far North Queensland

Addendum to Principal Cycle Network Plan

2021



Contents

Introduction	3
Priority Route Maps	3
Torres Shire Council	
Thursday Island (Map 1)	4
Northern Peninsula Area Regional Council	
Bamaga (Map 2)	5
Napranum Aboriginal Shire Council and	
Napranum (Map 3)	6
Weipa Town Authority	
Weipa (Map 4)	7
Cook Shire Council	
Cooktown (Map 5)	8
Wujal Wujal Aboriginal Shire Council	
Wujal Wujal (Map 6)	9
Douglas Shire Council	
Daintree (Map 7)	10
Mossman (Map 8)	11
Port Douglas (Map 9)	12
Mareeba Shire Council	
Julatten (Map 10)	13
Mount Molloy (Map 11)	14
Kuranda (Map 12)	15
Biboohra (Map 13)	16
Mareeba (Map 14)	17
Cairns Regional Council	
Palm Cove (Map 15)	18
Trinity Beach (Map 16)	19
Holloways Beach (Map 17)	20
Cairns (Map 18)	21
White Rock (Map 19)	22
Edmonton (Map 20)	23
Gordonvale (Map 21)	24
Babinda (Map 22)	25
Yarrabah Aboriginal Shire Council	
Yarrabah (Map 23)	26

Tablelands Regional	Council
---------------------	---------

rabiciando Negional Countin	
Walkamin (Map 24)	27
Tolga North (Map 25)	28
Tolga South (Map 26)	29
Kairi (Map 27)	30
Atherton (Map 28)	31
Yungaburra (Map 29)	32
Herberton (Map 30)	33
Malanda (Map 31)	34
Tarzali (Map 32)	35
Millaa Millaa (Map 33)	36
Ravenshoe (Map 34)	37
Wongabel (Map 35)	38
Cassowary Coast Regional Council	
Innisfail (Map 36)	39
Mourilyan (Map 37)	40
Silkwood (Map 38)	41
Mission Beach (Map 39)	42
South Mission Beach (Map 40)	43
Tully (Map 41)	44
Cardwell (Map 42)	45



Translating and interpreting assistance: The Queensland Government is committed to providing accessible services to Queenslanders from all cultural and linguistic backgrounds. If you have difficulty understanding this publication and need a translator, please call the Translating and Interpreting Service (TIS National) on 13 14 50 and ask them to telephone the Queensland Department of Transport and Main Roads on 13 74 68.



Copyright: This publication is protected by the Copyright Act 1968. © State of Queensland, 2021.

License: The material in this work is licensed by the Department of Transport and Main Roads under a Creative Commons Attribution 4.0 International licence (CC BY 4.0), with the exception of:

- · the Queensland Coat of Arms
- this department's logo

- any third party material, and
- any material protected by a trademark.

More information on the CC BY licence is set out as follows:

 Creative Commons website www.creativecommons.org Attribution 4.0 international (CC BY 4.0) https://creativecommons.org/licenses/by/4.0/

Attribution: The CC BY licence is a standard form licence agreement that allows you to copy and redistribute the material in any medium or format, as well as remix, transform, and build upon the material, on the condition that you provide a link to the licence, you indicate if changes were made, and you attribute the material as follows:

© State of Queensland (Department of Transport and Main Roads), *Priority Route Maps, Far North Queensland, Addendum to Principle Cycle Network Plan*, 2021, is licensed under CC BY 4.0.

Enquiries about the use of any material in this publication can be sent to the department at: copyright@tmr.qov.au.

Disclaimer: While every care has been taken in preparing this publication, to the extent permitted by law, the State of Queensland accepts no responsibility and disclaims all liability (including without limitation, liability in negligence) for all expenses, losses (including direct and indirect loss), damages and costs incurred as a result of decisions or actions taken as a result of any data, information, statement or advice, expressed or implied, contained within. To the best of our knowledge, the content was correct at the time of publishing.

1 Introduction

The Priority Route Maps are an addendum to the *Far North Queensland Principal Cycle Network Plan*. The plan shows the core routes needed to get more people cycling, more often. Routes shown are indicative. The plan is intended to support, guide and inform the planning, design and construction of the transport network. Priority Route Maps identify the delivery priority state and local governments have assigned to principal routes in each local government area.

1.1 Role of Priority Route Maps

The Priority Route Maps guide state and local government investment to deliver the principal cycle network.

The Priority Route Maps assist agencies to identify and use a range of mechanisms to deliver the principal cycle network such as state and local government capital works programs, road resealing and other maintenance programs. The maps also guide assessment of Queensland Government Cycle Network Local Government Grants program applications.

The maps do not impact implementation of the Department of Transport and Main Roads' *Cycling Infrastructure Policy*. Department-funded projects on principal routes must explicitly provide cycling infrastructure within the project's scope, regardless of delivery priority reflected on the maps.

1.2 Update of Priority Route Maps

In 2017, the Priority Route Maps were published, to be updated every two years. In 2019, the department collaborated with local government to update the maps to reflect current delivery priorities. Principal routes were identified as:

- Priority A (focus of delivery in the next 10 years)
- Priority B (for delivery in the next 10 to 15 years)
- Priority C (for delivery in the next 15 to 20 years)
- Priority D (for delivery in the next 20 years or more)
- Existing (as reported by local road authority).

Routes identified as Priority A, B, C, or D may have existing cycling infrastructure on them. The priority reflects that the road authority may intend to undertake further planning, design and/ or construction on the route such as an upgrade of the existing infrastructure or filling missing links.

Routes reported by the road authority as Existing have not been verified on ground. The existing cycling infrastructure has not been reported or confirmed. The Priority Route Maps should therefore not be used for navigation or trip planning purposes.

The priority given to each route was informed by consultation with local government and the Department of Transport and Main Roads regional officers. Prioritisation considered safety, demand, land use and network connectivity data, along with planning, feasibility and opportunities. Consultation with cycling and other stakeholders will occur as part of future detailed investigations of the principal routes.

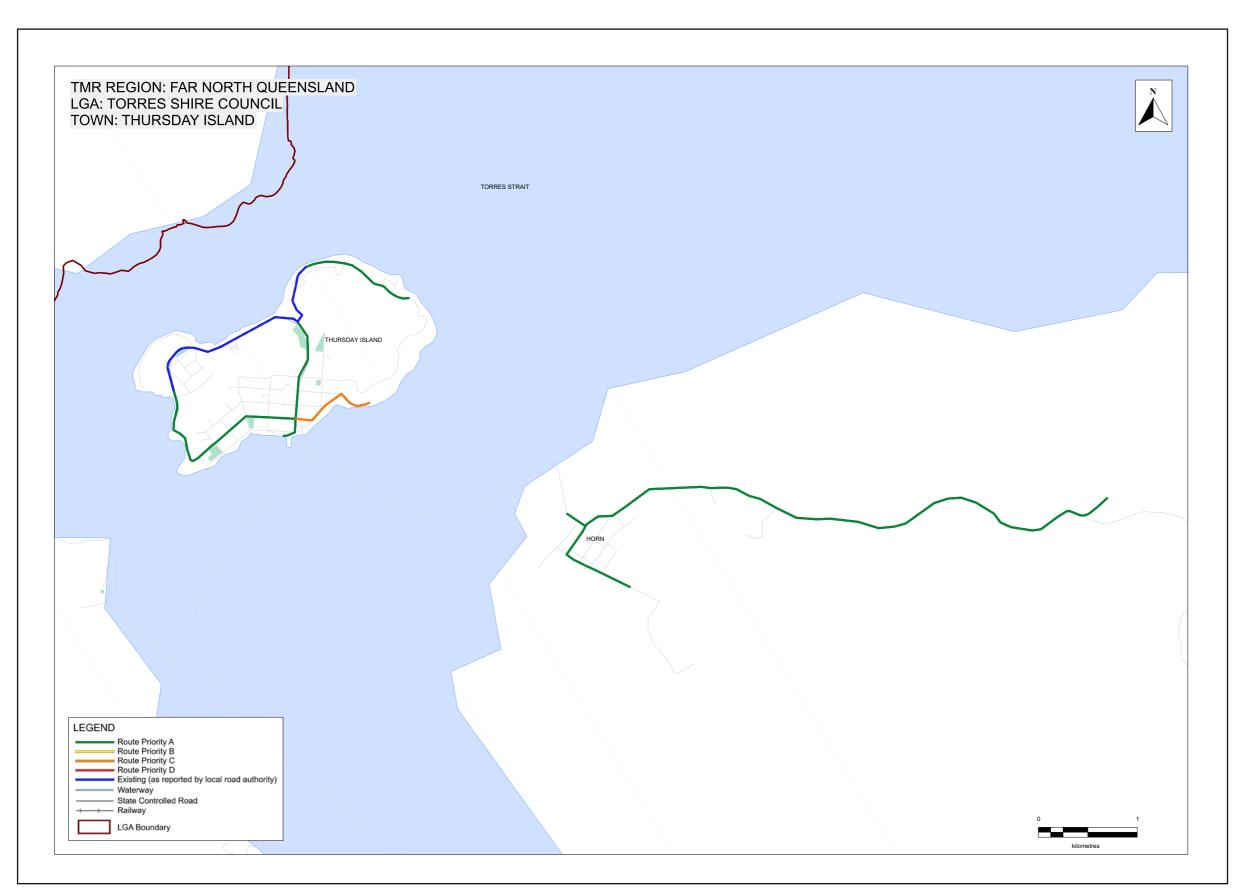
1.3 Endorsement and review

The Priority Route Maps have been endorsed by all local governments covered and by the Department of Transport and Main Roads. The maps will be regularly reviewed to track delivery and respond to changing circumstances such as changes in demand, priority and funding availability.

2 Priority Route Maps

This section presents the Priority Route Maps by local government area.

Torres Shire Council – Thursday Island



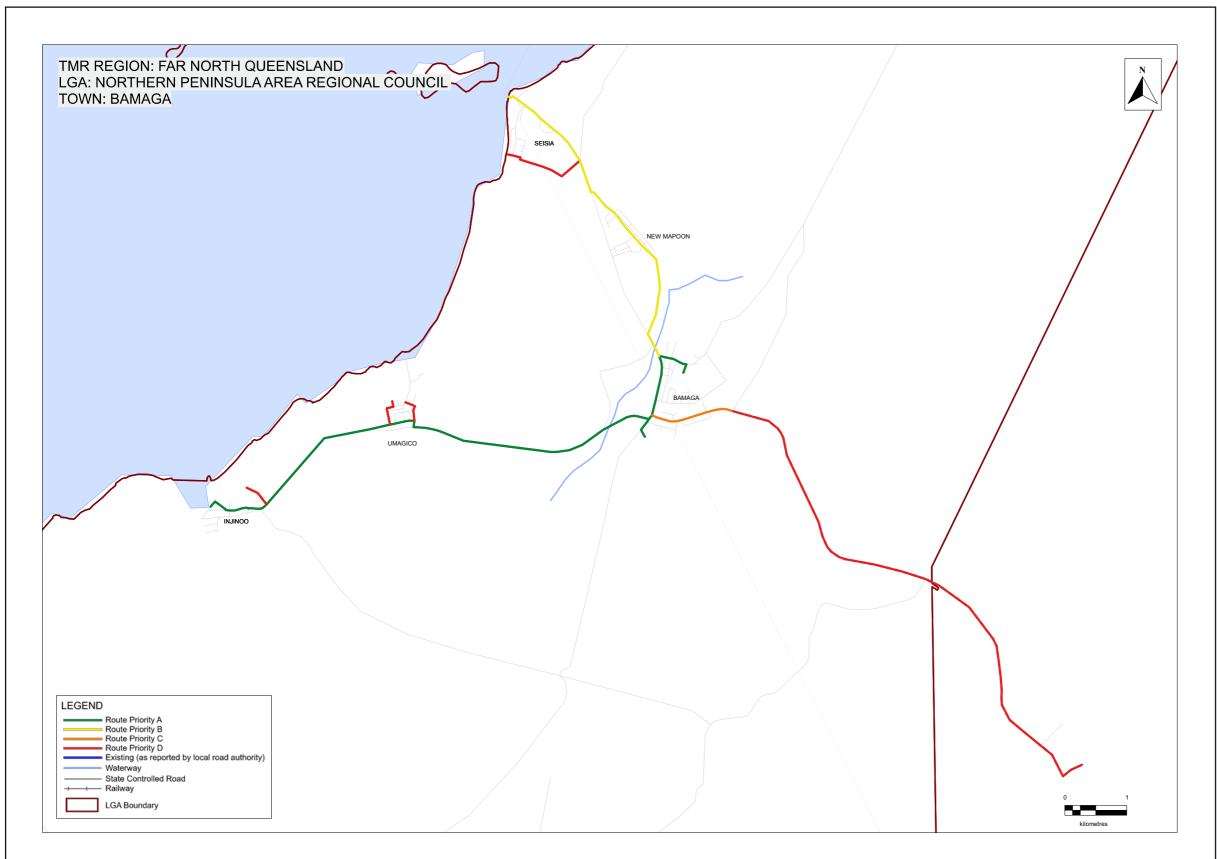
Priority Route Map 1

Far North Queensland Principal Cycle Network

The routes shown are indicative and exist to guide further planning that will determine the precise routes and design of cycle facilities.



Northern Peninsula Area Regional Council – Bamaga



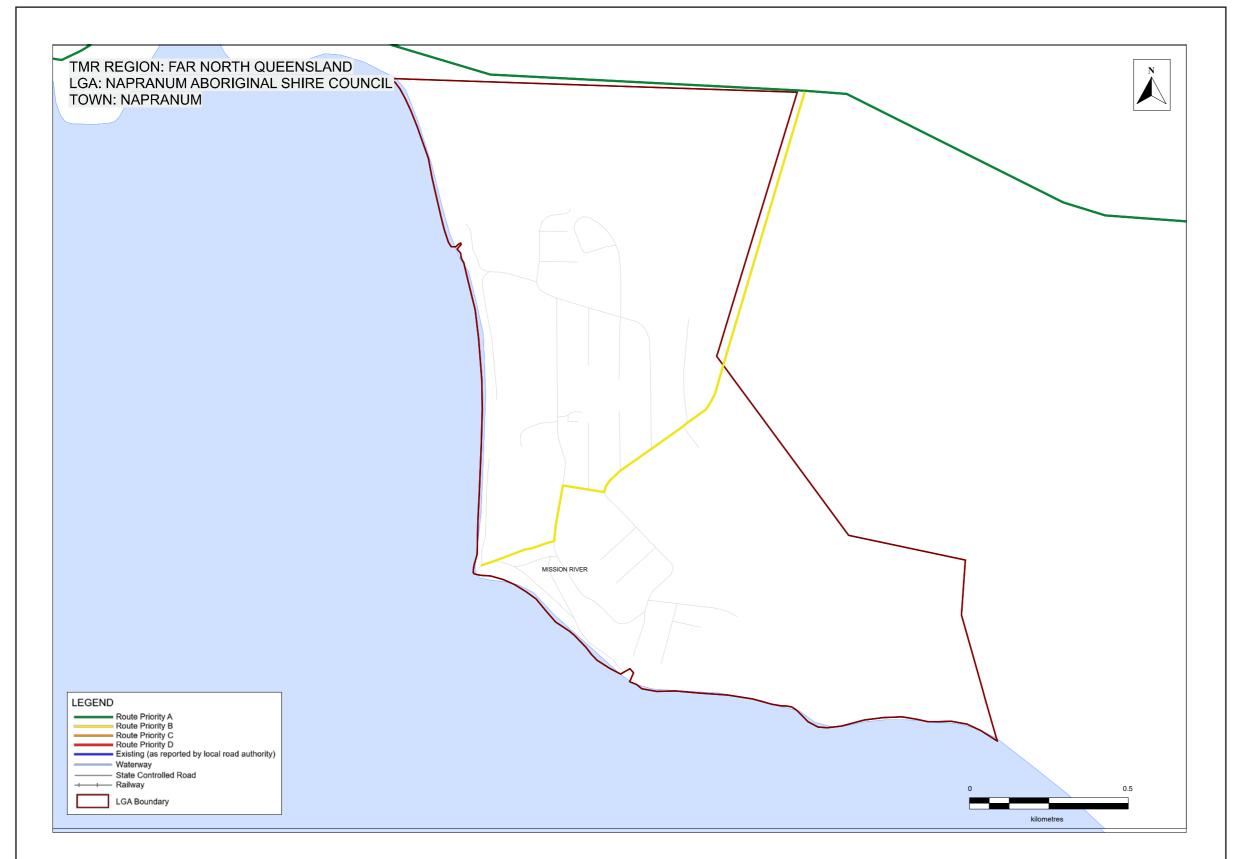
Priority Route Map 2

Far North Queensland Principal Cycle Network

The routes shown are indicative and exist to guide further planning that will determine the precise routes and design of cycle facilities.



Napranum Aboriginal Shire Council – Napranum



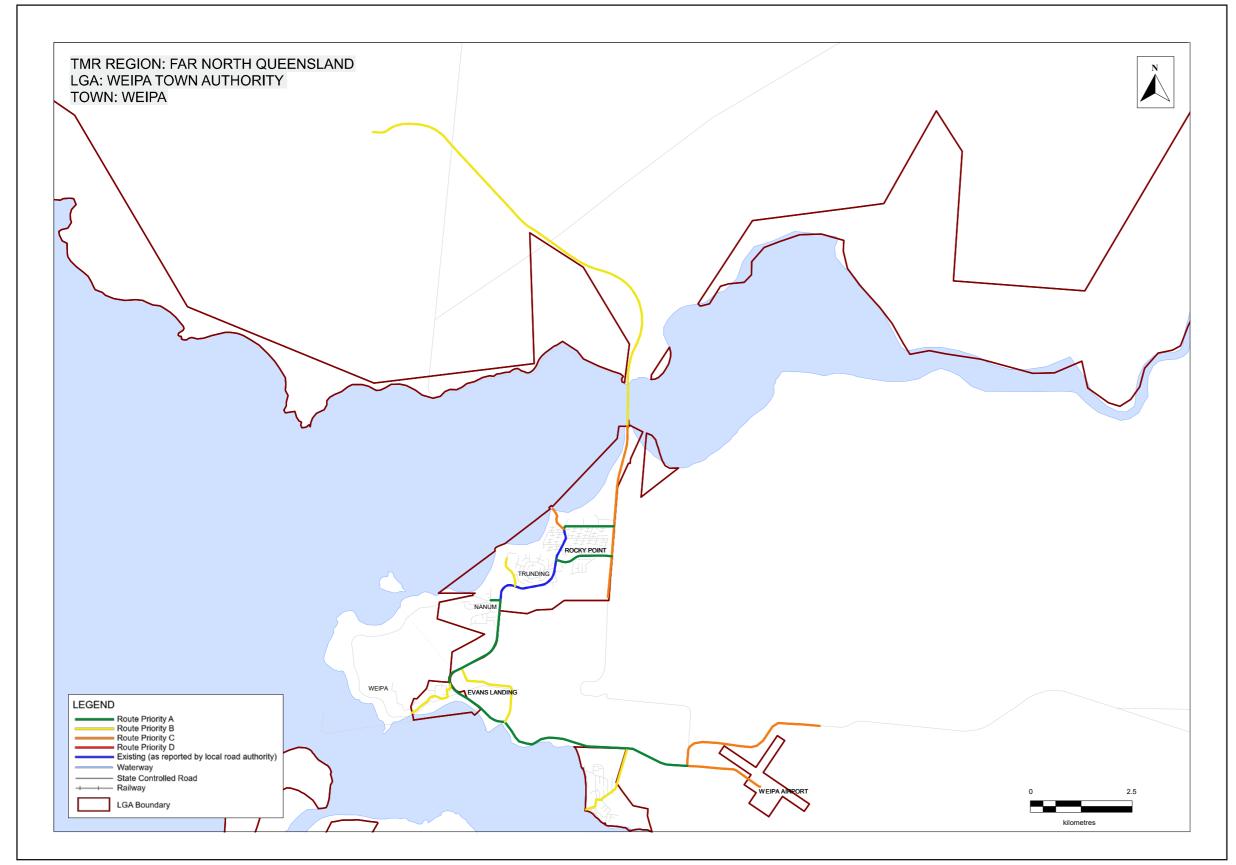
Priority Route Map 3

Far North Queensland Principal Cycle Network

The routes shown are indicative and exist to guide further planning that will determine the precise routes and design of cycle facilities.



Weipa Town Authority – Weipa



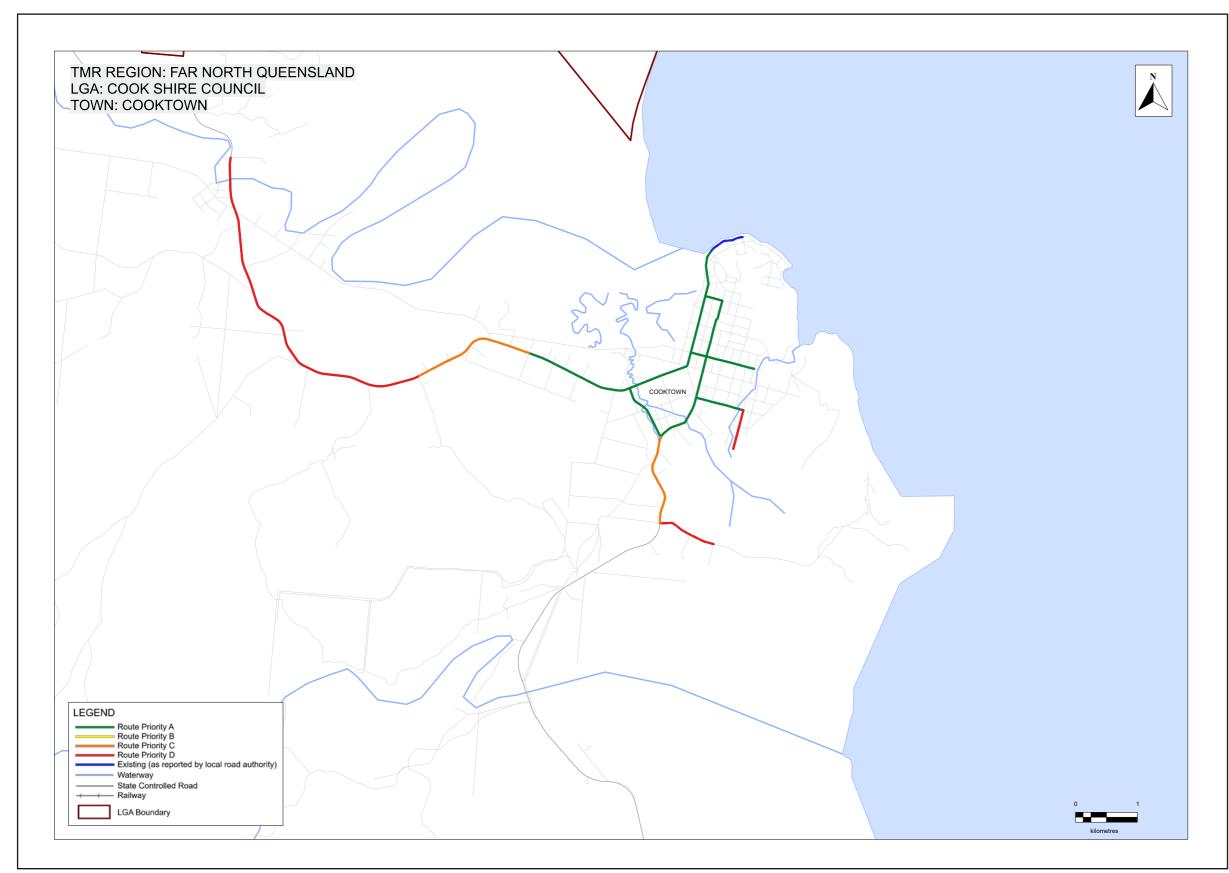
Priority Route Map 4

Far North Queensland Principal Cycle Network

The routes shown are indicative and exist to guide further planning that will determine the precise routes and design of cycle facilities.



Cook Shire Council – Cooktown



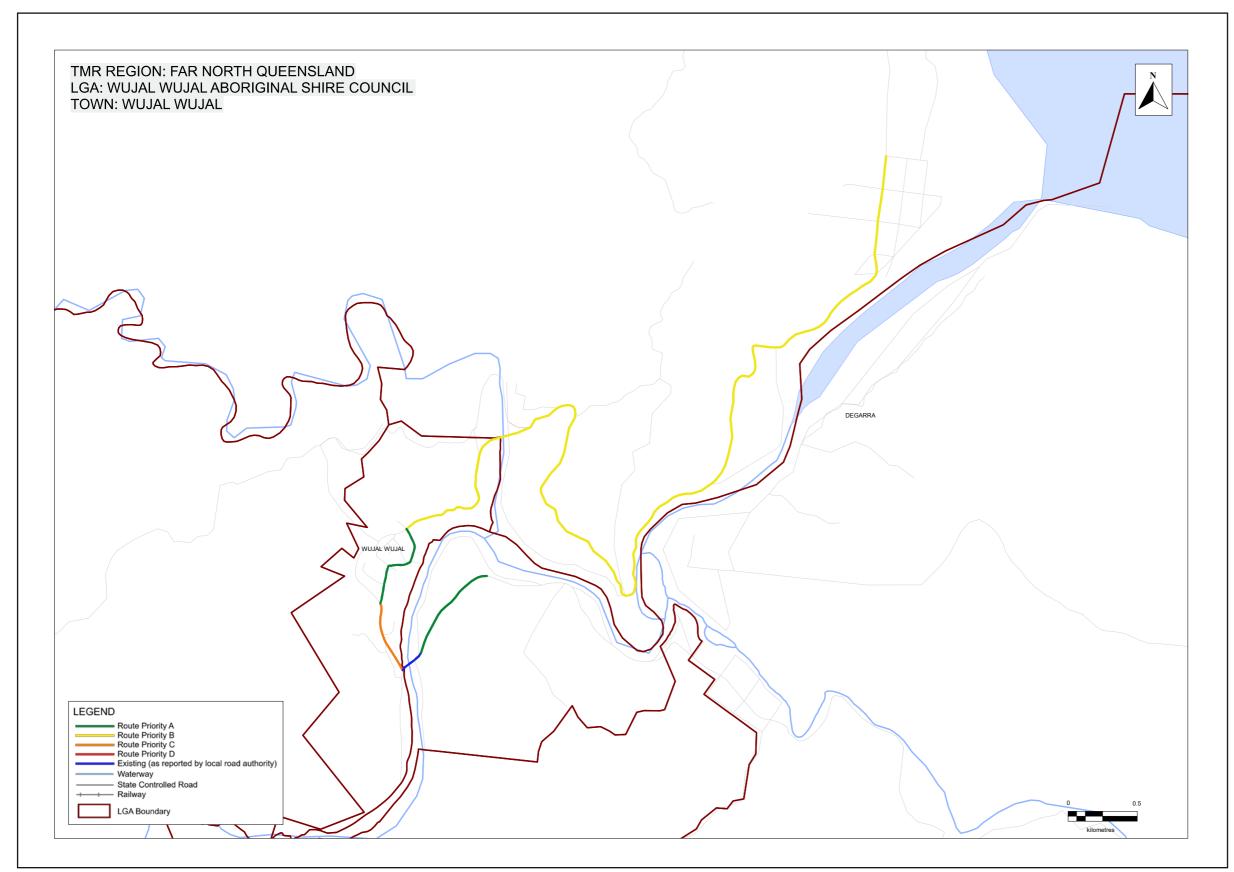
Priority Route Map 5

Far North Queensland Principal Cycle Network

The routes shown are indicative and exist to guide further planning that will determine the precise routes and design of cycle facilities.



Wujal Wujal Aboriginal Shire Council – Wujal Wujal



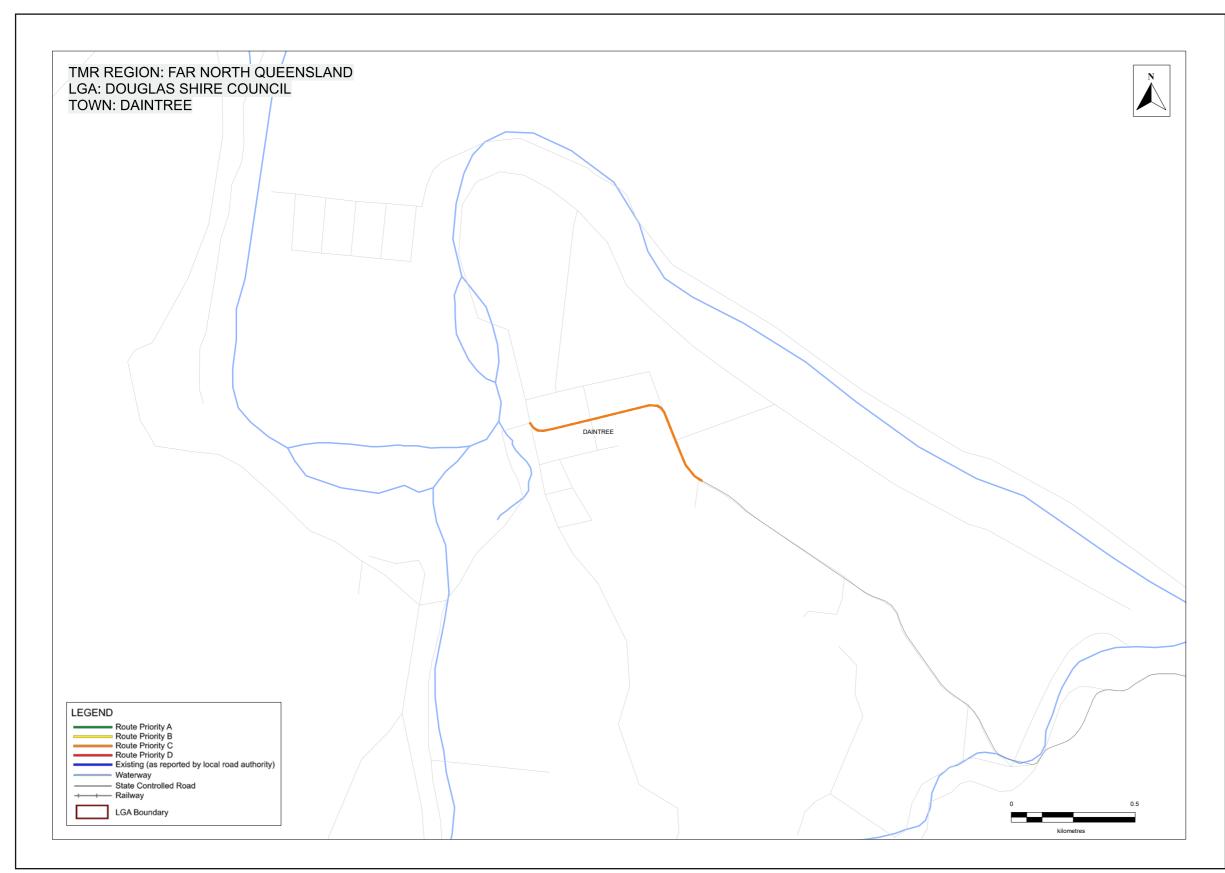
Priority Route Map 6

Far North Queensland Principal Cycle Network

The routes shown are indicative and exist to guide further planning that will determine the precise routes and design of cycle facilities.



Douglas Shire Council – Daintree



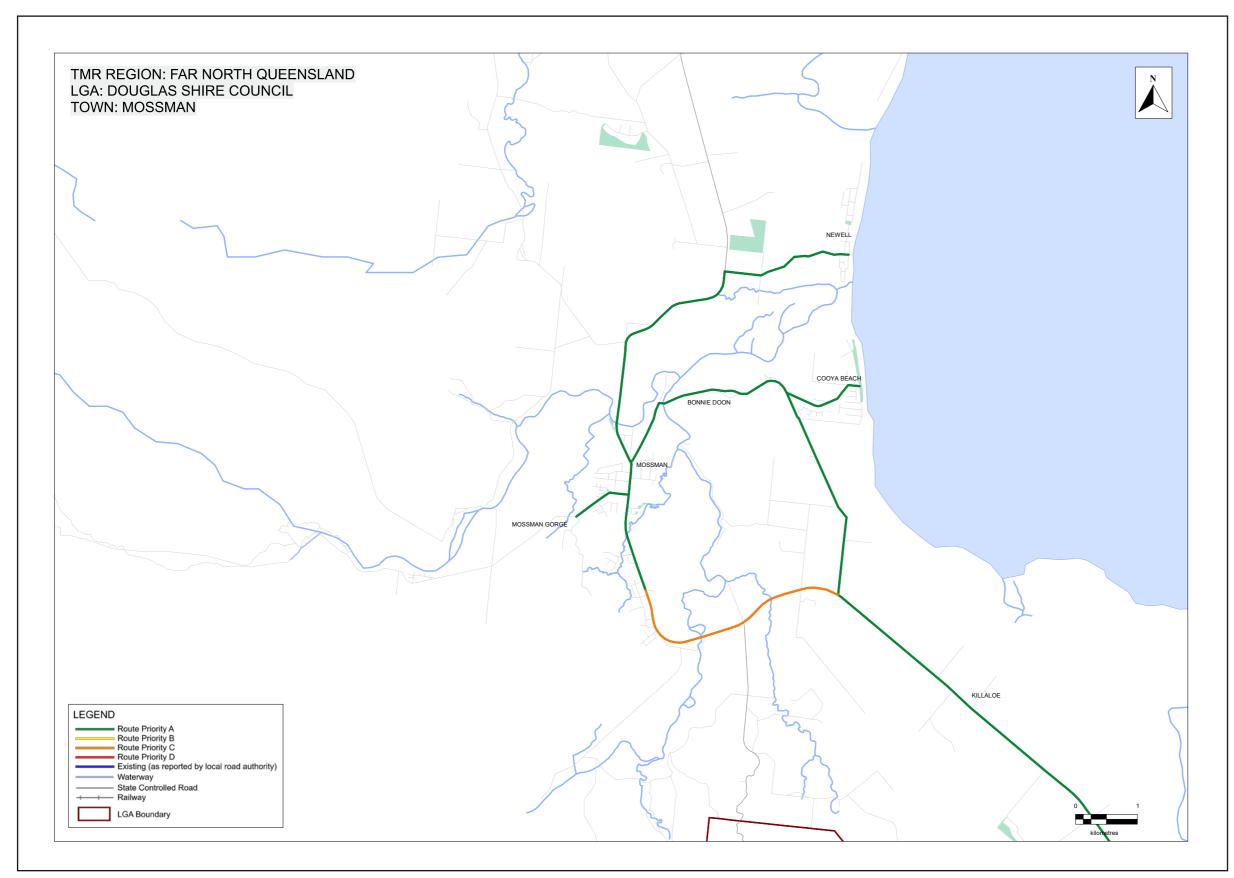
Priority Route Map 7

Far North Queensland Principal Cycle Network

The routes shown are indicative and exist to guide further planning that will determine the precise routes and design of cycle facilities.



Douglas Shire Council – Mossman



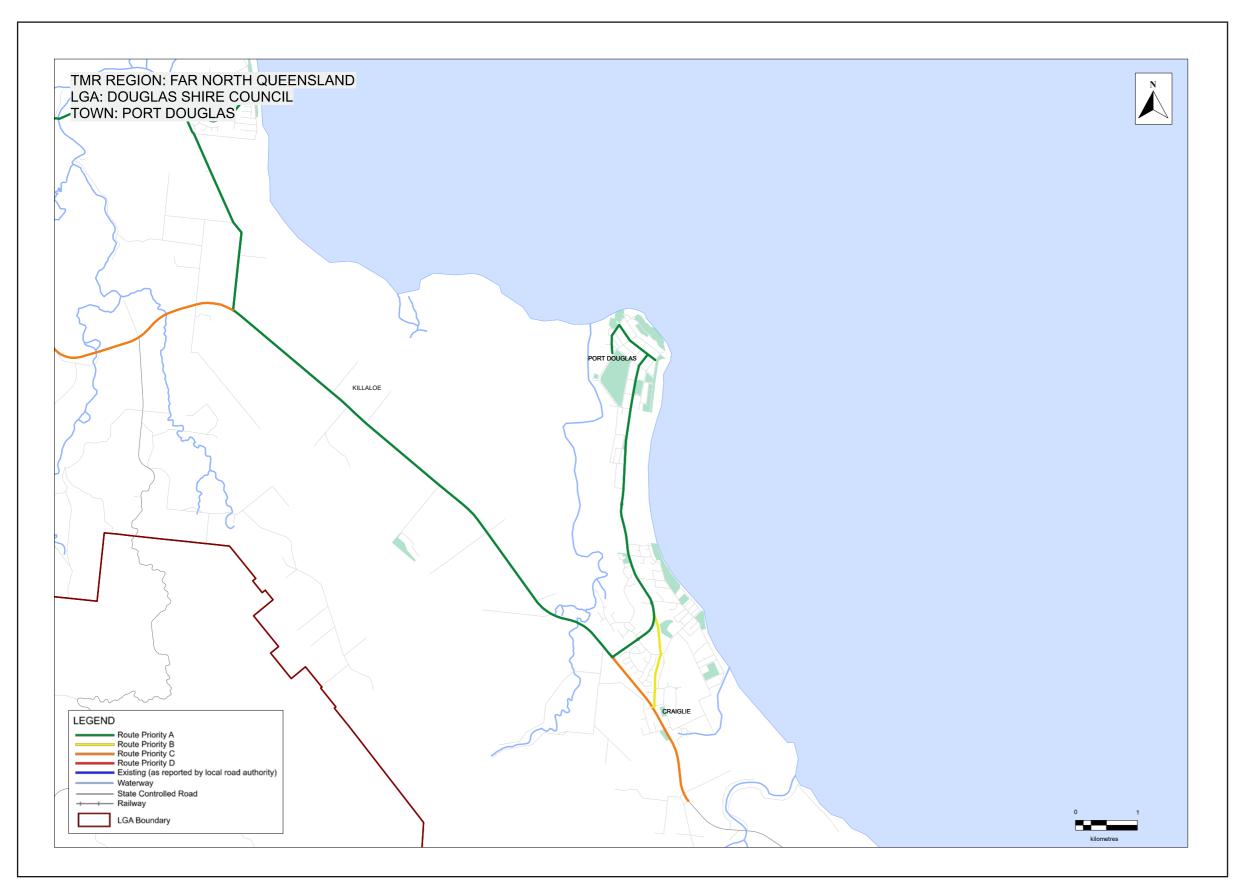
Priority Route Map 8

Far North Queensland Principal Cycle Network

The routes shown are indicative and exist to guide further planning that will determine the precise routes and design of cycle facilities.



Douglas Shire Council – Port Douglas



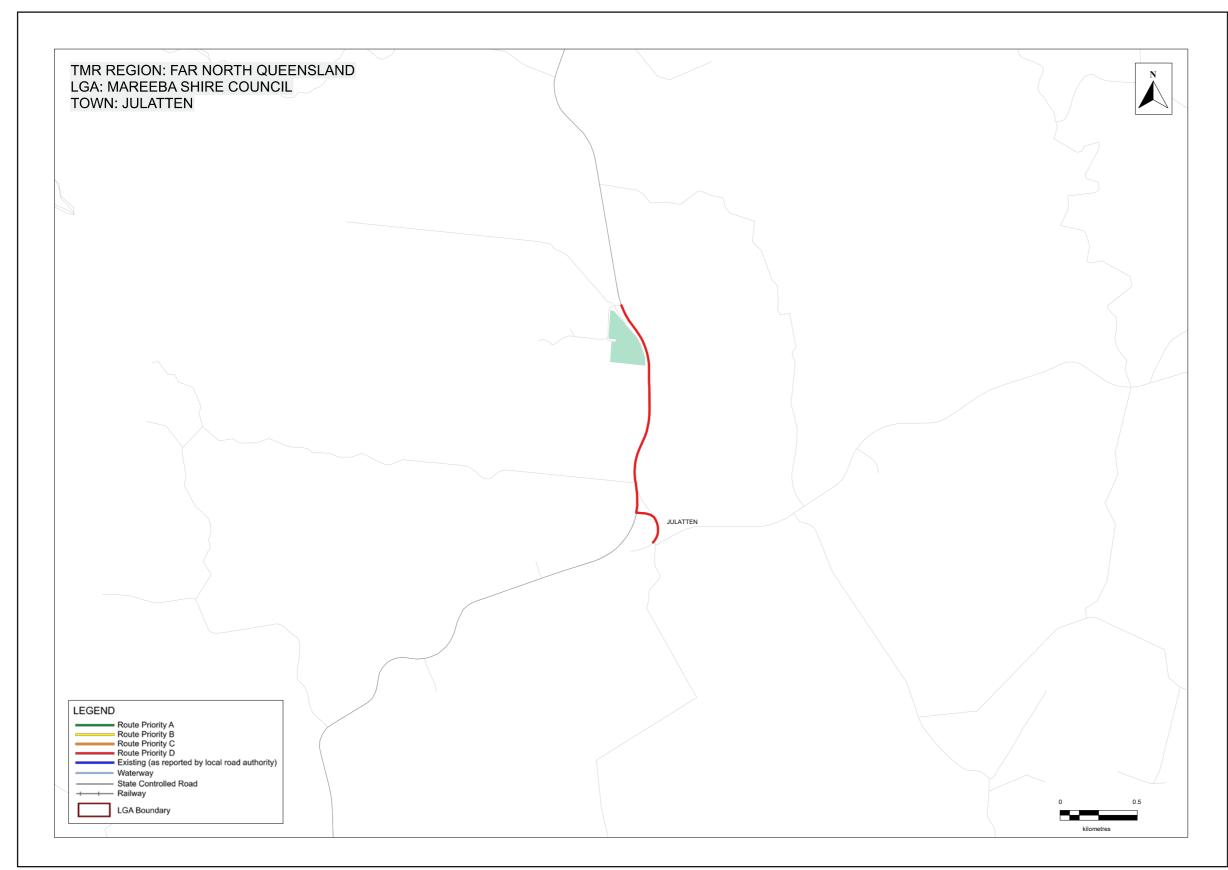
Priority Route Map 9

Far North Queensland Principal Cycle Network

The routes shown are indicative and exist to guide further planning that will determine the precise routes and design of cycle facilities.



Mareeba Shire Council – Julatten



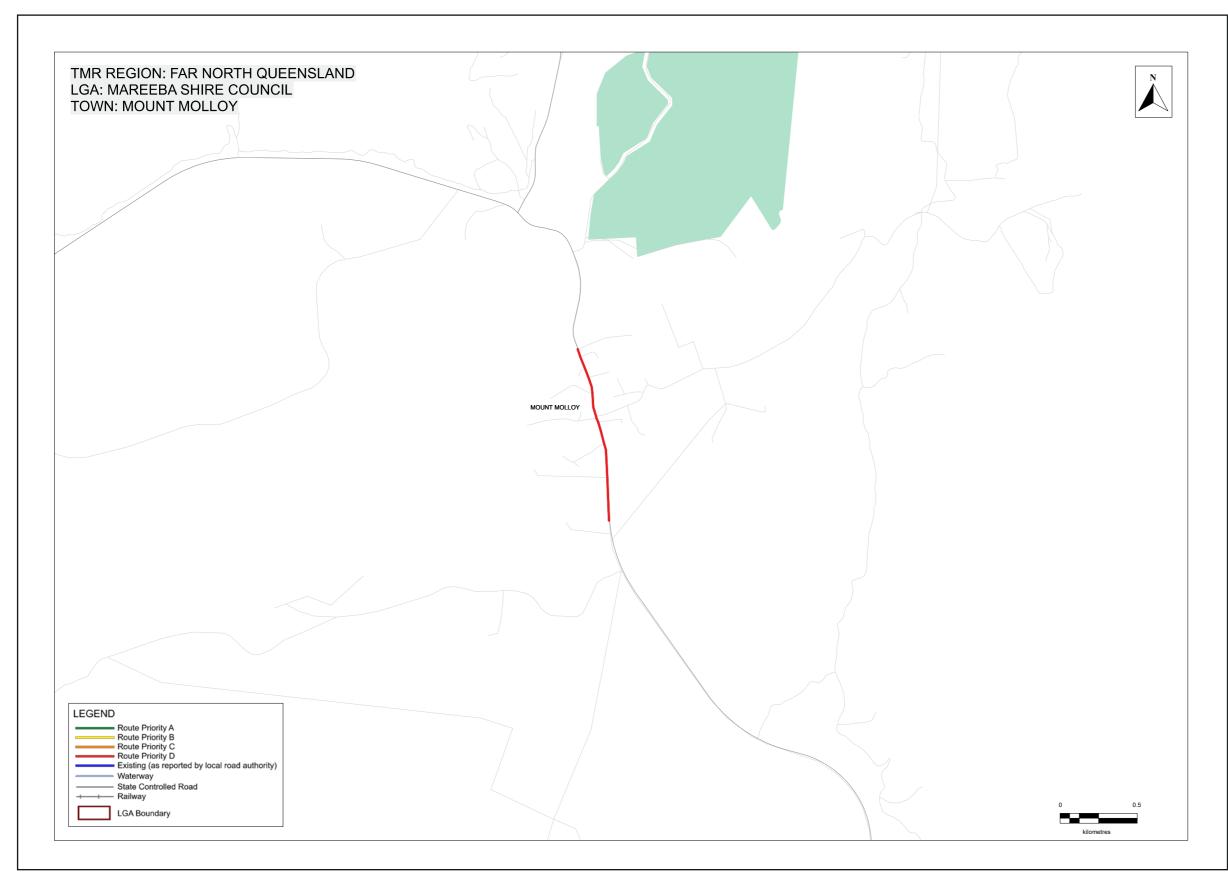
Priority Route Map 10

Far North Queensland Principal Cycle Network

The routes shown are indicative and exist to guide further planning that will determine the precise routes and design of cycle facilities.



Mareeba Shire Council – Mount Molloy



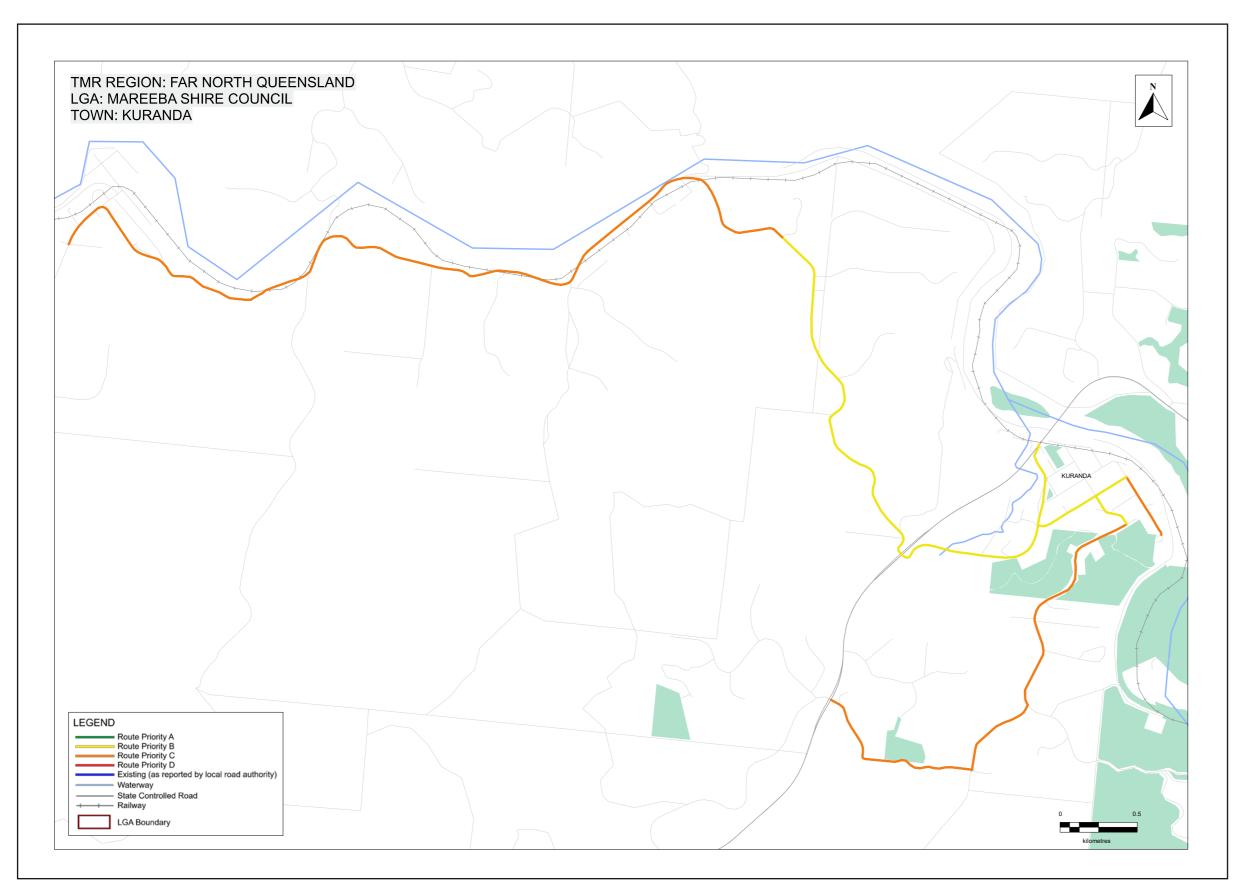
Priority Route Map 11

Far North Queensland Principal Cycle Network

The routes shown are indicative and exist to guide further planning that will determine the precise routes and design of cycle facilities.



Mareeba Shire Council - Kuranda



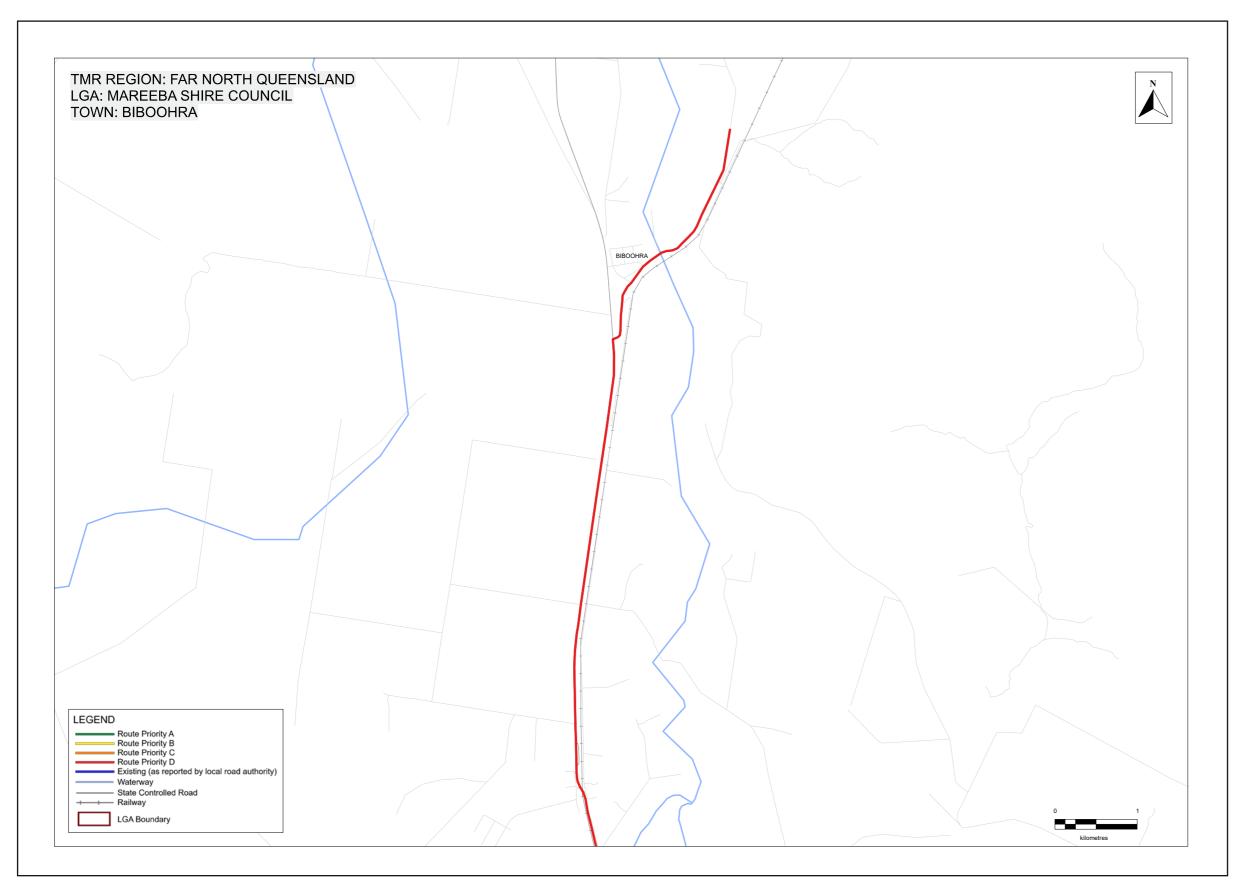
Priority Route Map 12

Far North Queensland Principal Cycle Network

The routes shown are indicative and exist to guide further planning that will determine the precise routes and design of cycle facilities.



Mareeba Shire Council – Biboohra



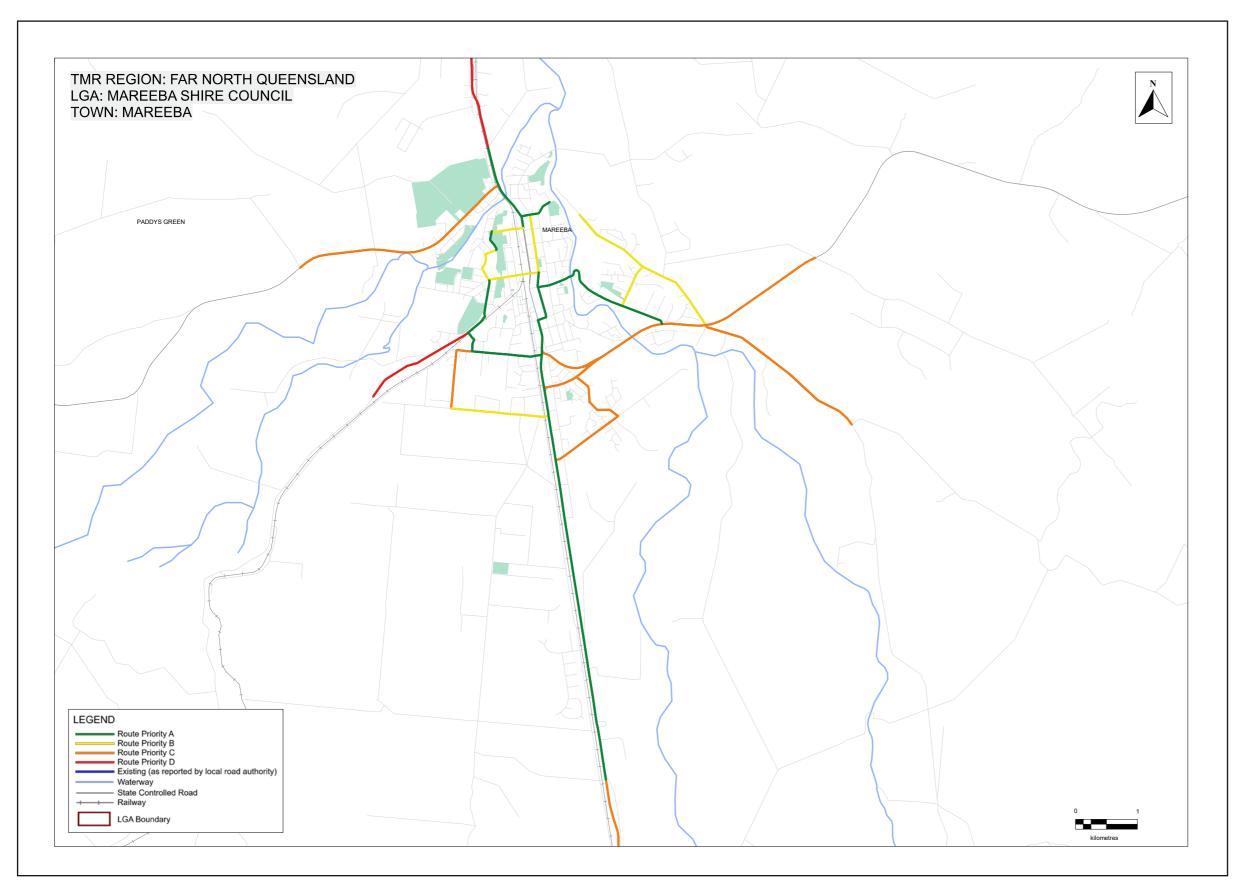
Priority Route Map 13

Far North Queensland Principal Cycle Network

The routes shown are indicative and exist to guide further planning that will determine the precise routes and design of cycle facilities.



Mareeba Shire Council – Mareeba



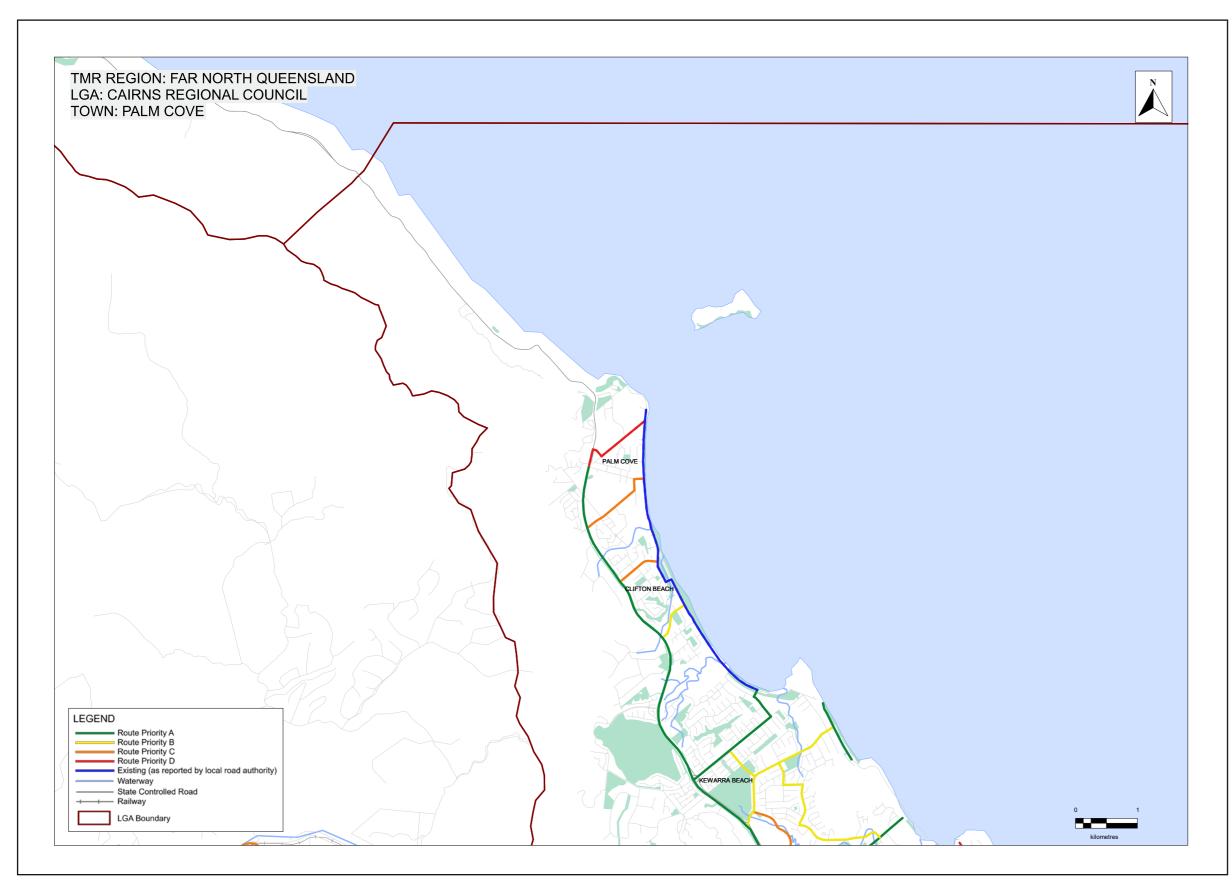
Priority Route Map 14

Far North Queensland Principal Cycle Network

The routes shown are indicative and exist to guide further planning that will determine the precise routes and design of cycle facilities.



Cairns Regional Council – Palm Cove



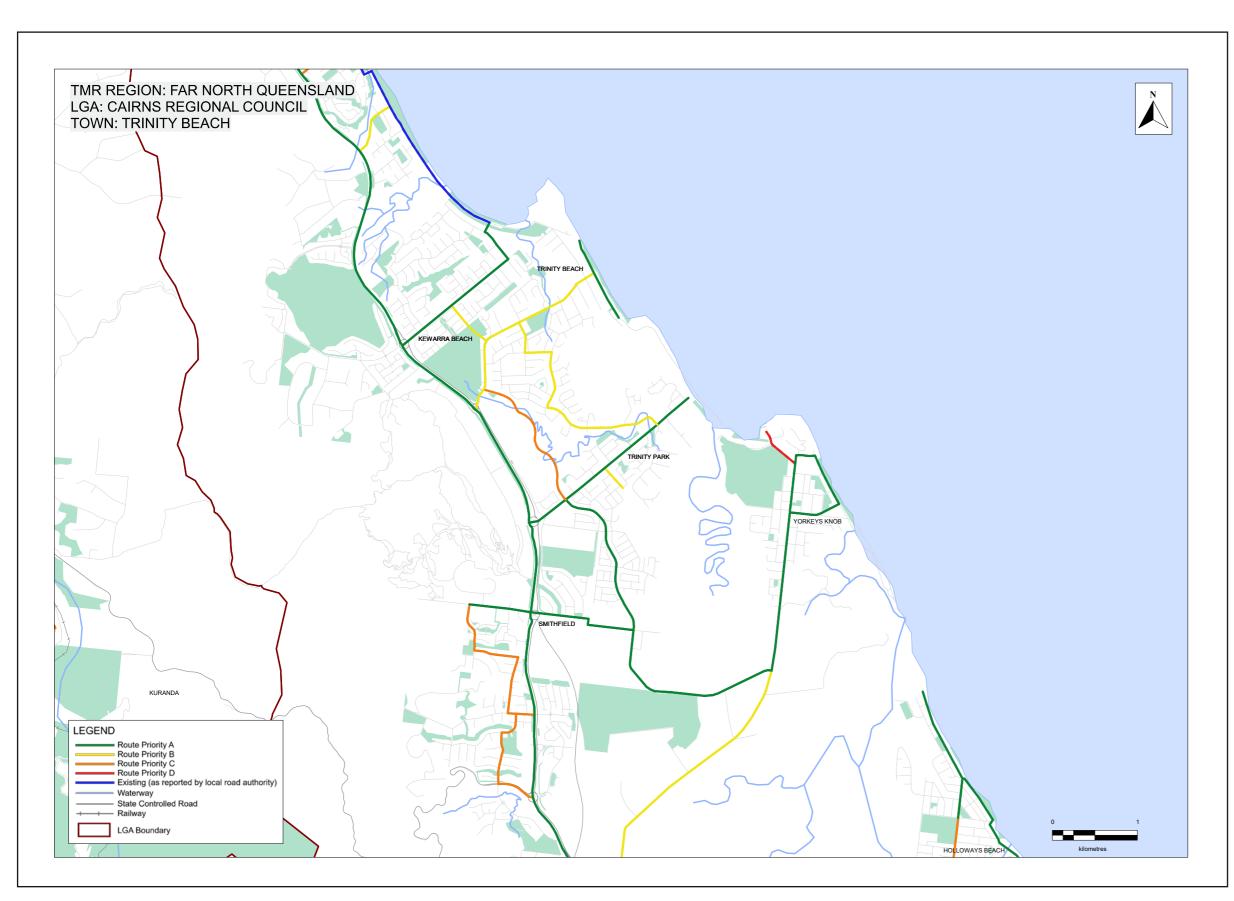
Priority Route Map 15

Far North Queensland Principal Cycle Network

The routes shown are indicative and exist to guide further planning that will determine the precise routes and design of cycle facilities.



Cairns Regional Council – Trinity Beach



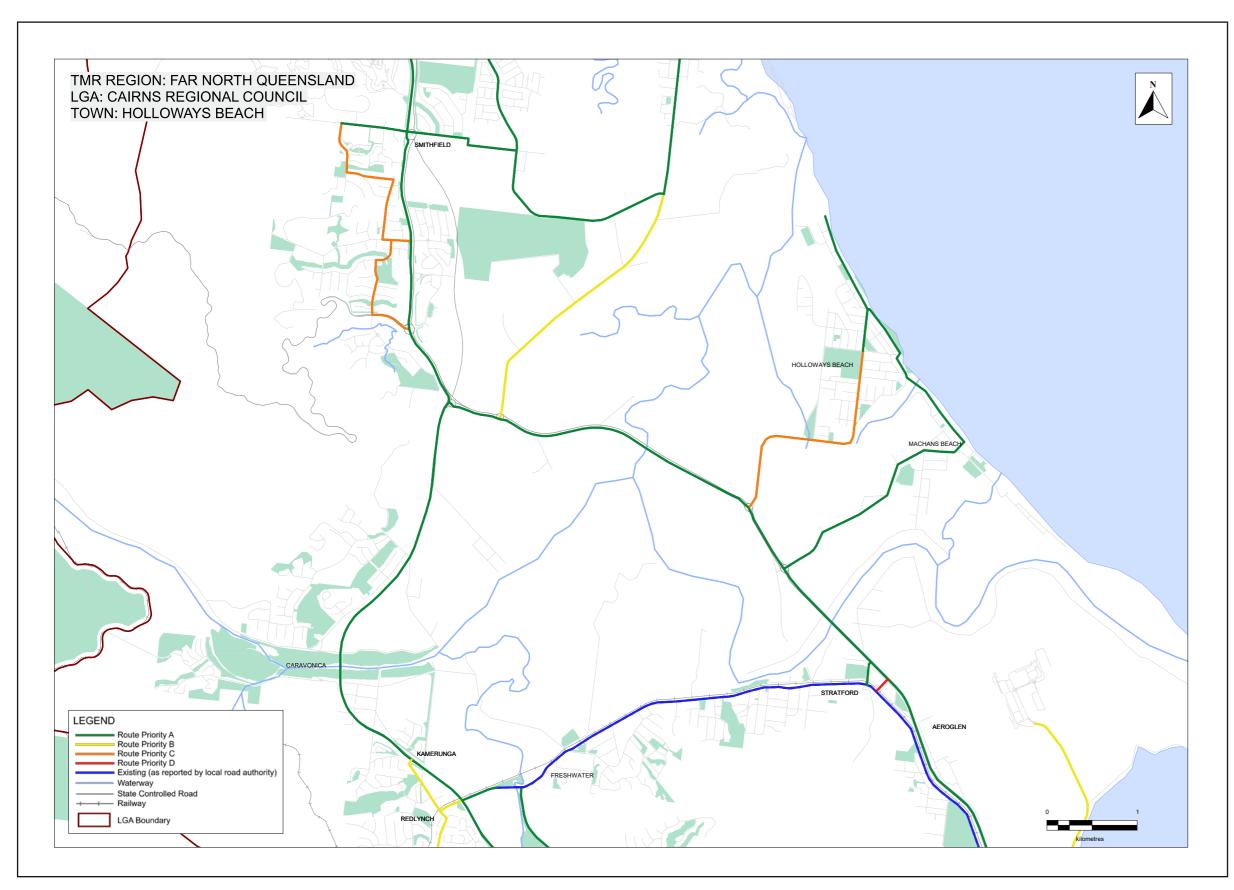
Priority Route Map 16

Far North Queensland Principal Cycle Network

The routes shown are indicative and exist to guide further planning that will determine the precise routes and design of cycle facilities.



Cairns Regional Council – Holloways Beach



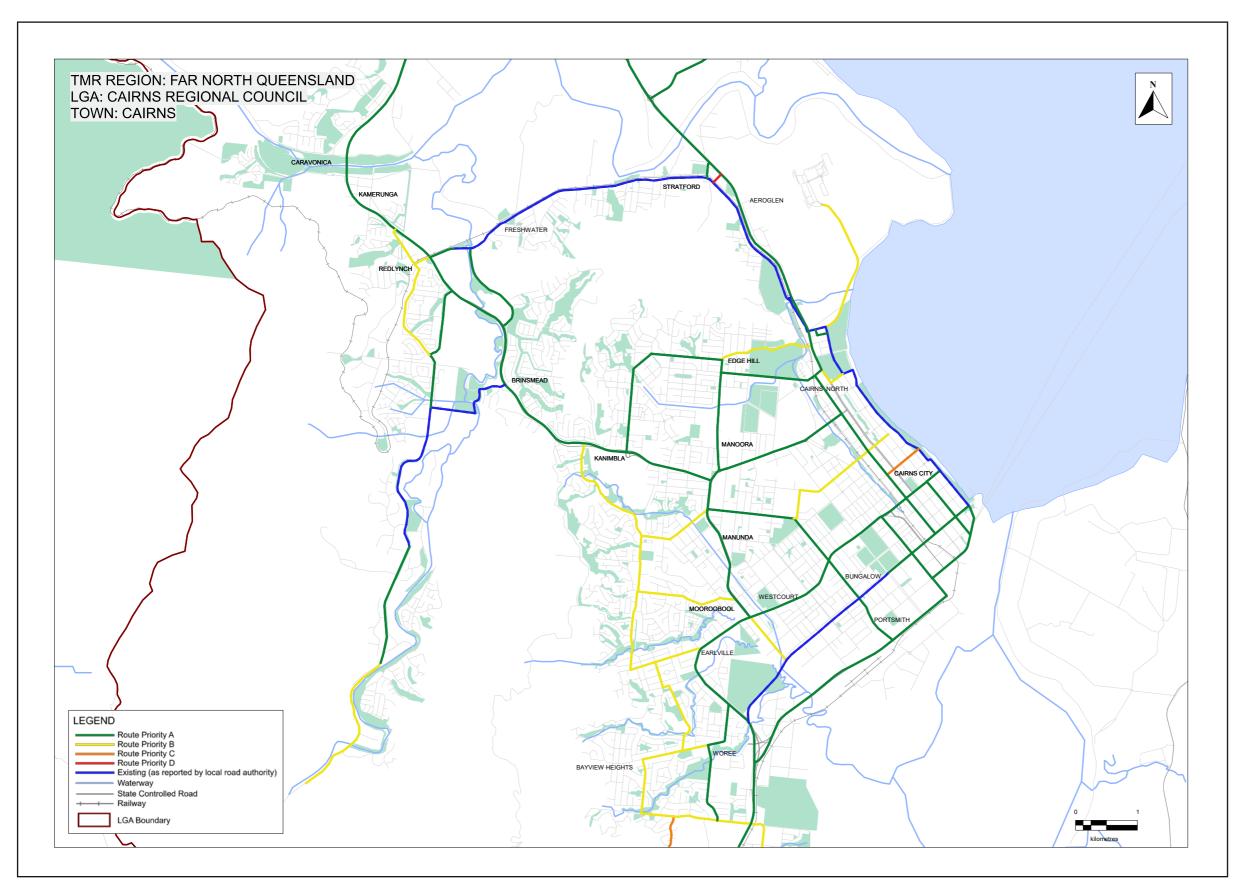
Priority Route Map 17

Far North Queensland Principal Cycle Network

The routes shown are indicative and exist to guide further planning that will determine the precise routes and design of cycle facilities.



Cairns Regional Council – Cairns



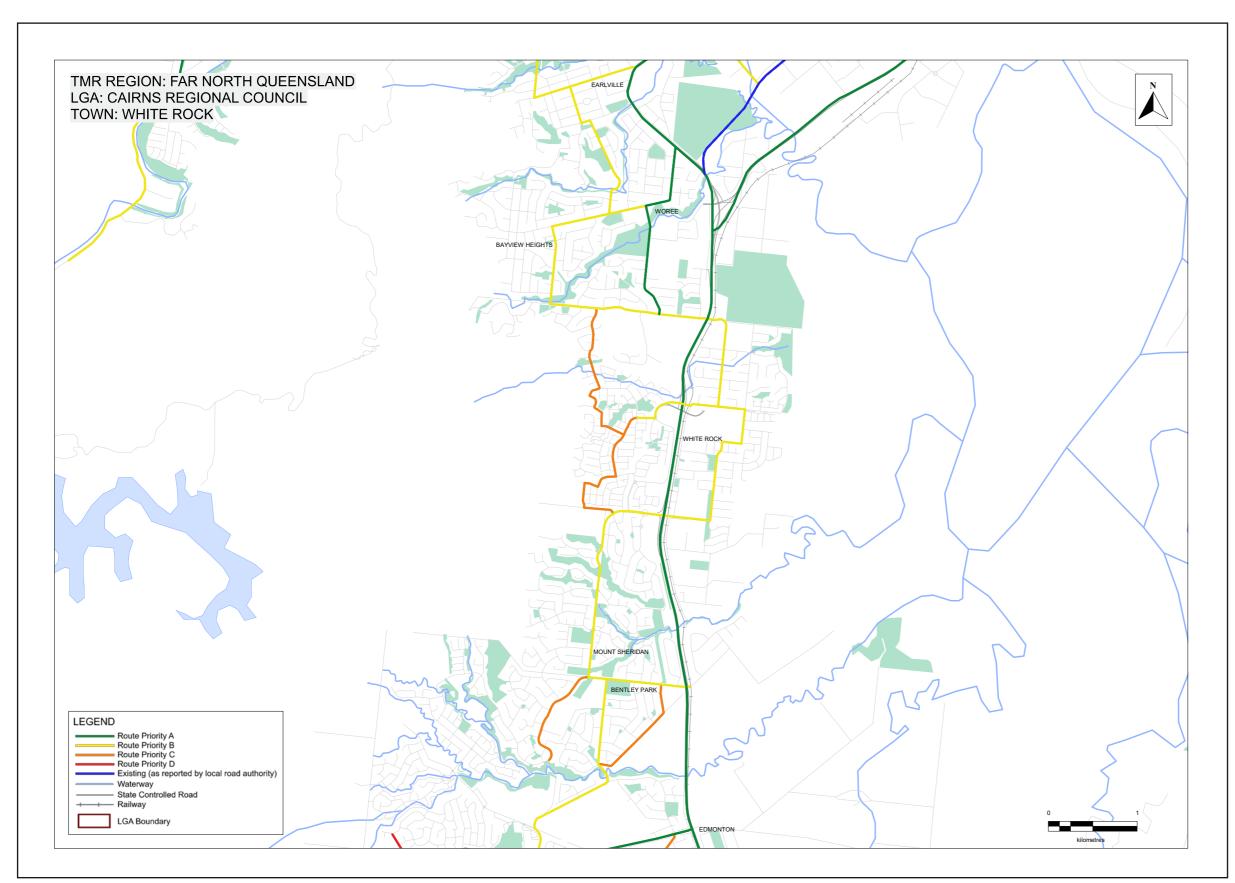
Priority Route Map 18

Far North Queensland Principal Cycle Network

The routes shown are indicative and exist to guide further planning that will determine the precise routes and design of cycle facilities.



Cairns Regional Council – White Rock



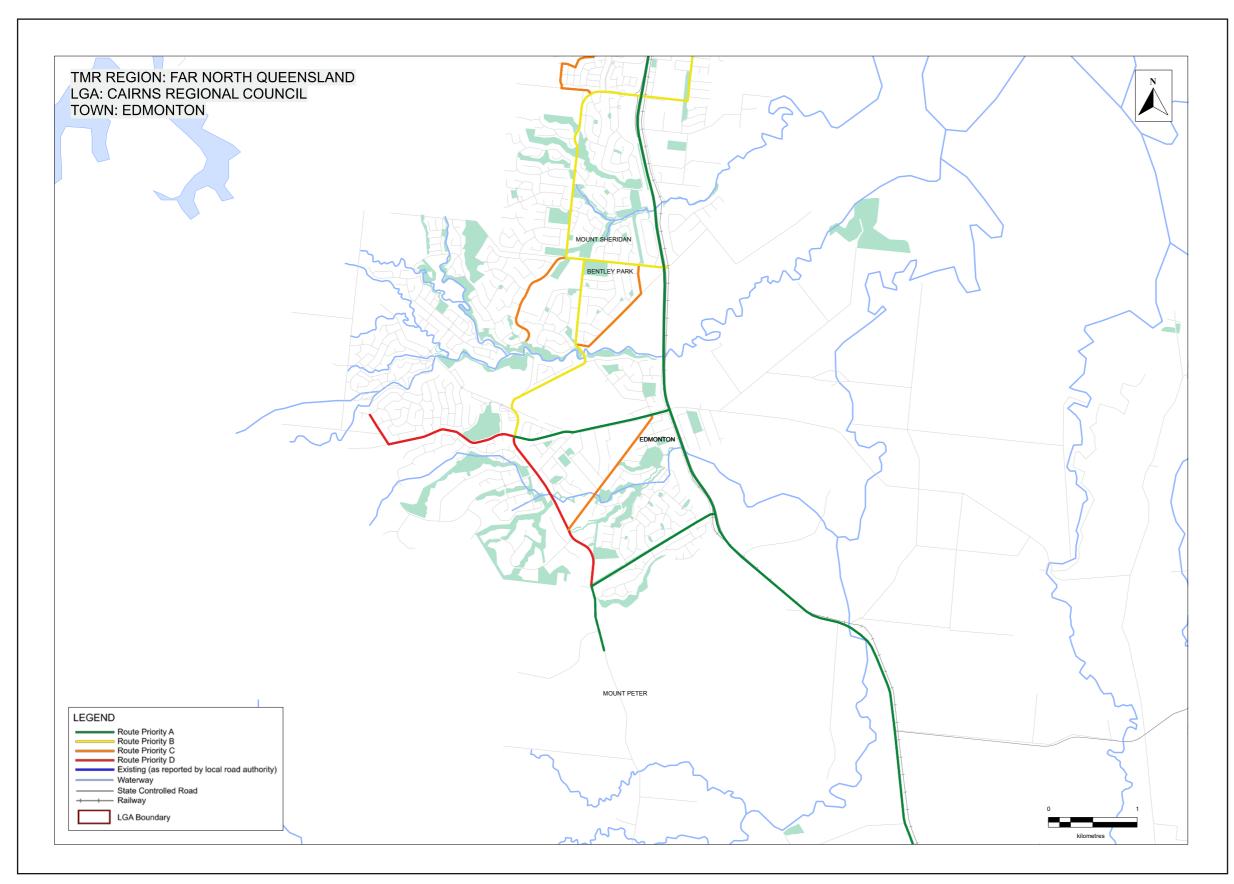
Priority Route Map 19

Far North Queensland Principal Cycle Network

The routes shown are indicative and exist to guide further planning that will determine the precise routes and design of cycle facilities.



Cairns Regional Council – Edmonton



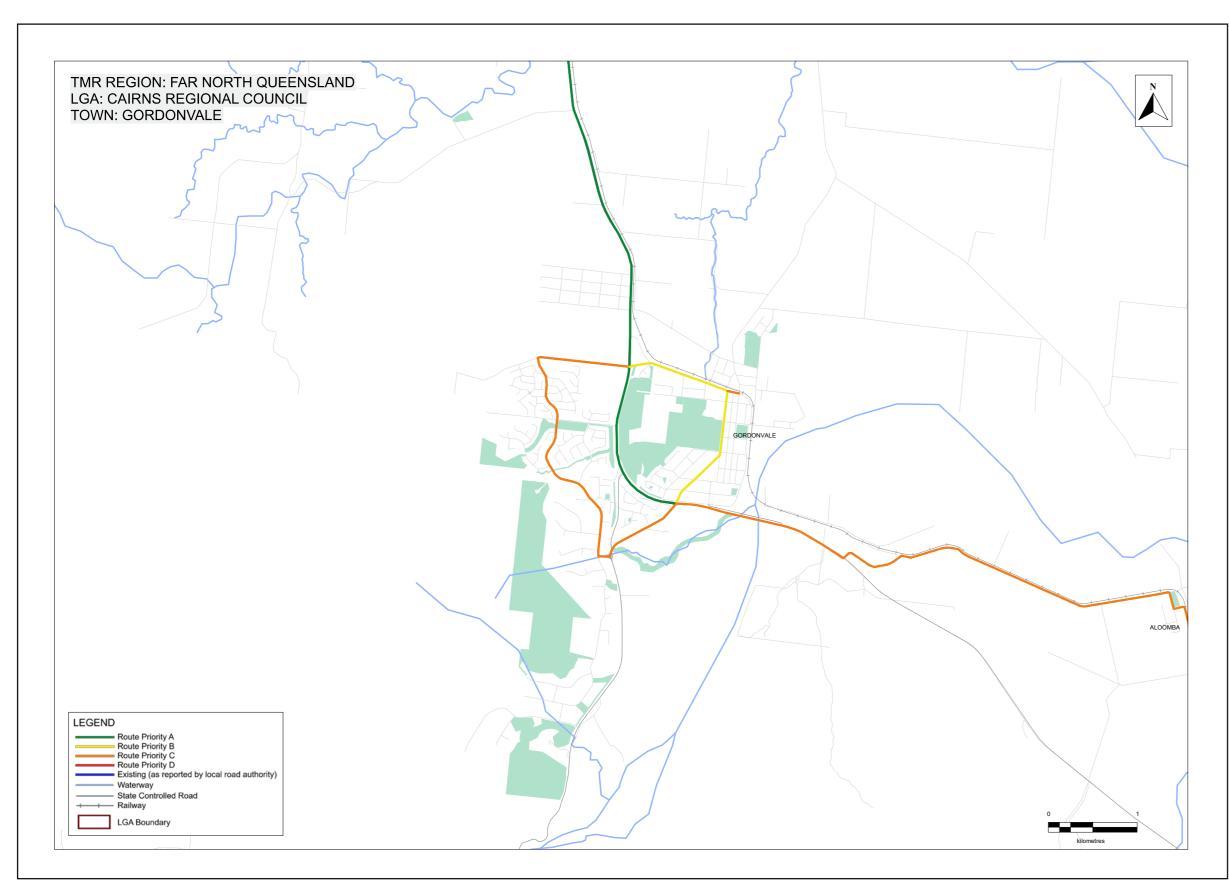
Priority Route Map 20

Far North Queensland Principal Cycle Network

The routes shown are indicative and exist to guide further planning that will determine the precise routes and design of cycle facilities.



Cairns Regional Council – Gordonvale



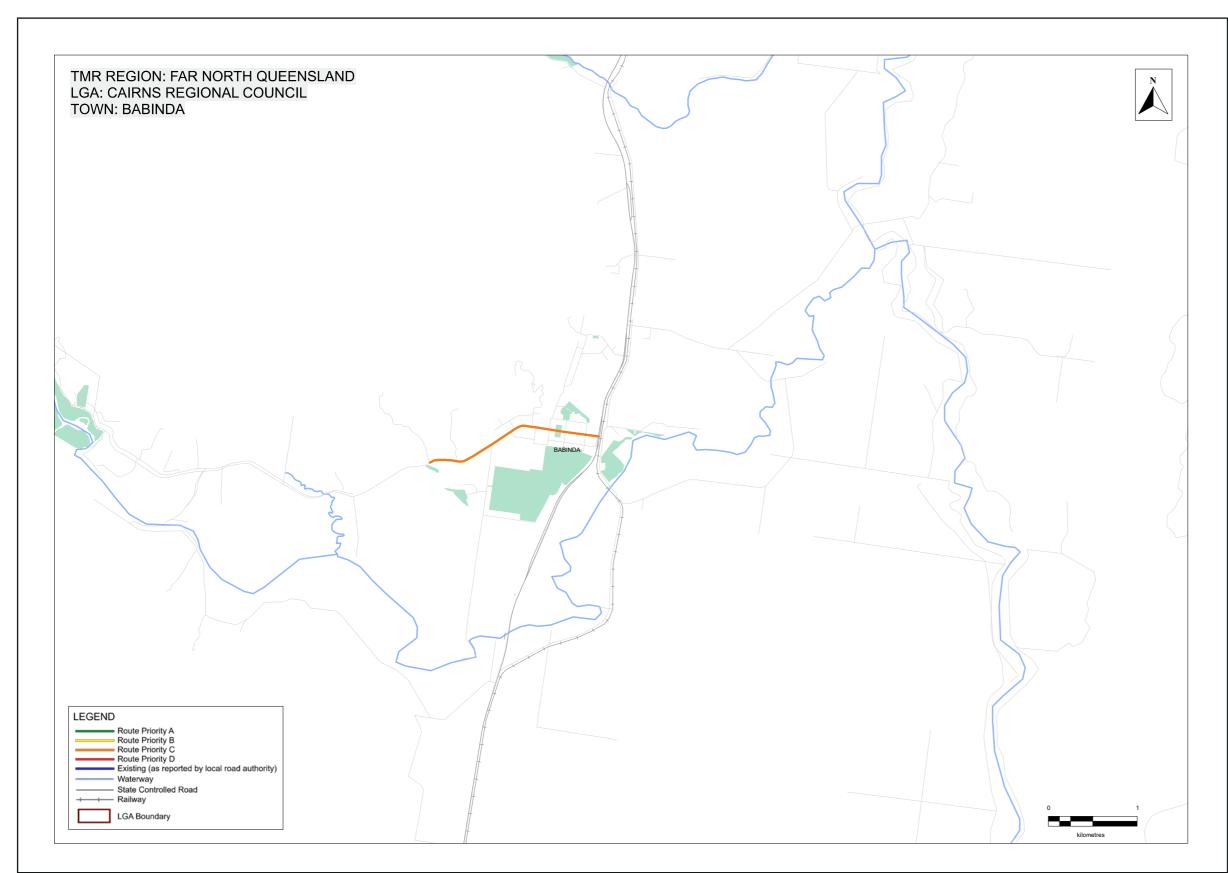
Priority Route Map 21

Far North Queensland Principal Cycle Network

The routes shown are indicative and exist to guide further planning that will determine the precise routes and design of cycle facilities.



Cairns Regional Council – Babinda



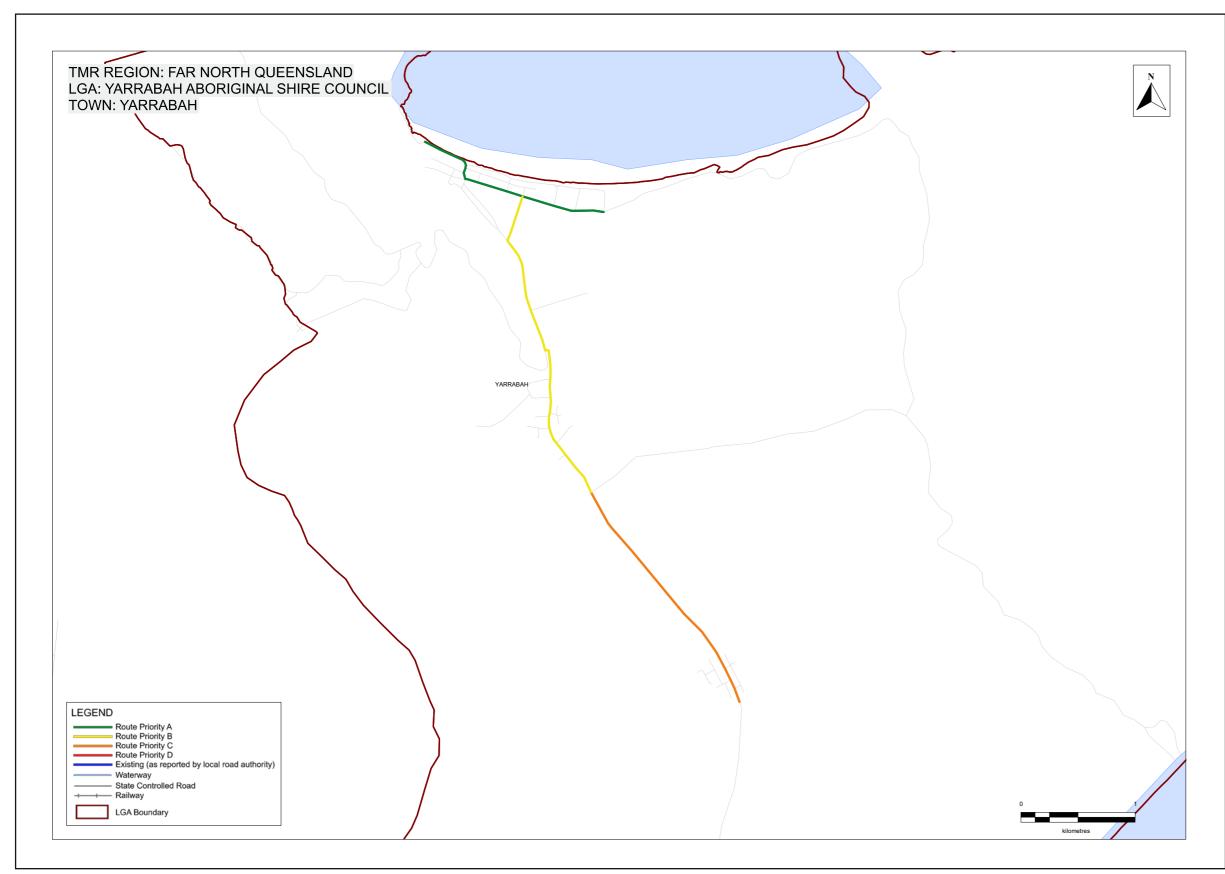
Priority Route Map 22

Far North Queensland Principal Cycle Network

The routes shown are indicative and exist to guide further planning that will determine the precise routes and design of cycle facilities.



Yarrabah Aboriginal Shire Council – Yarrabah



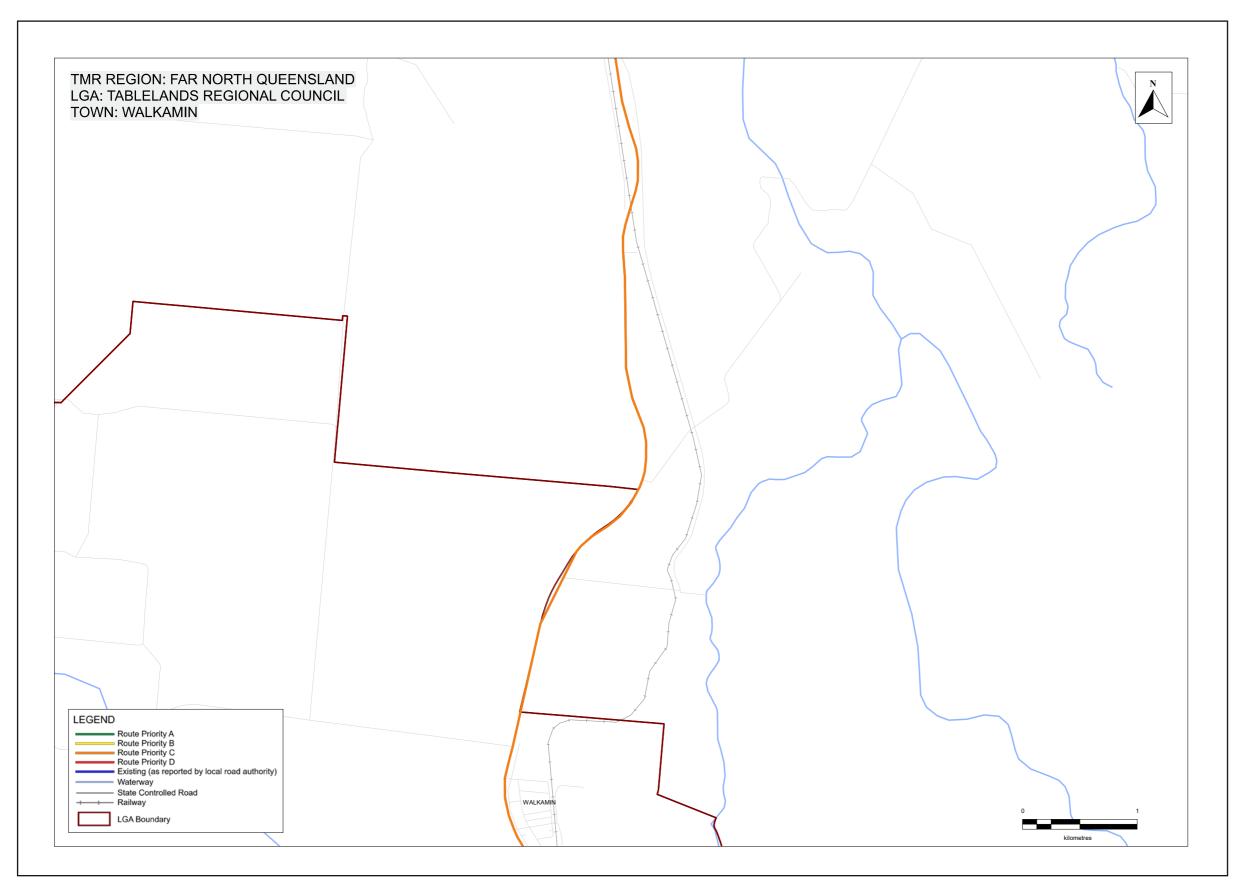
Priority Route Map 23

Far North Queensland Principal Cycle Network

The routes shown are indicative and exist to guide further planning that will determine the precise routes and design of cycle facilities.



Tablelands Regional Council – Walkamin



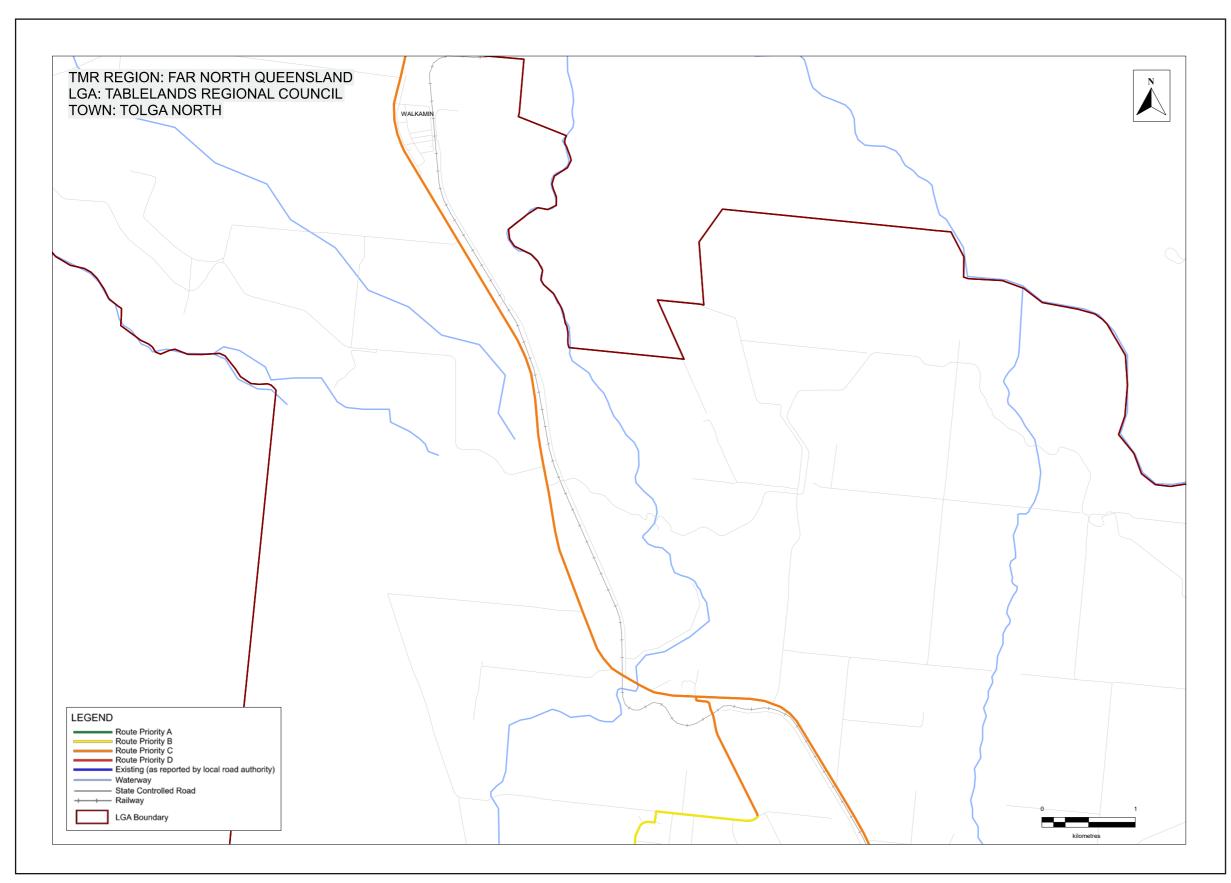
Priority Route Map 24

Far North Queensland Principal Cycle Network

The routes shown are indicative and exist to guide further planning that will determine the precise routes and design of cycle facilities.



Tablelands Regional Council – Tolga North



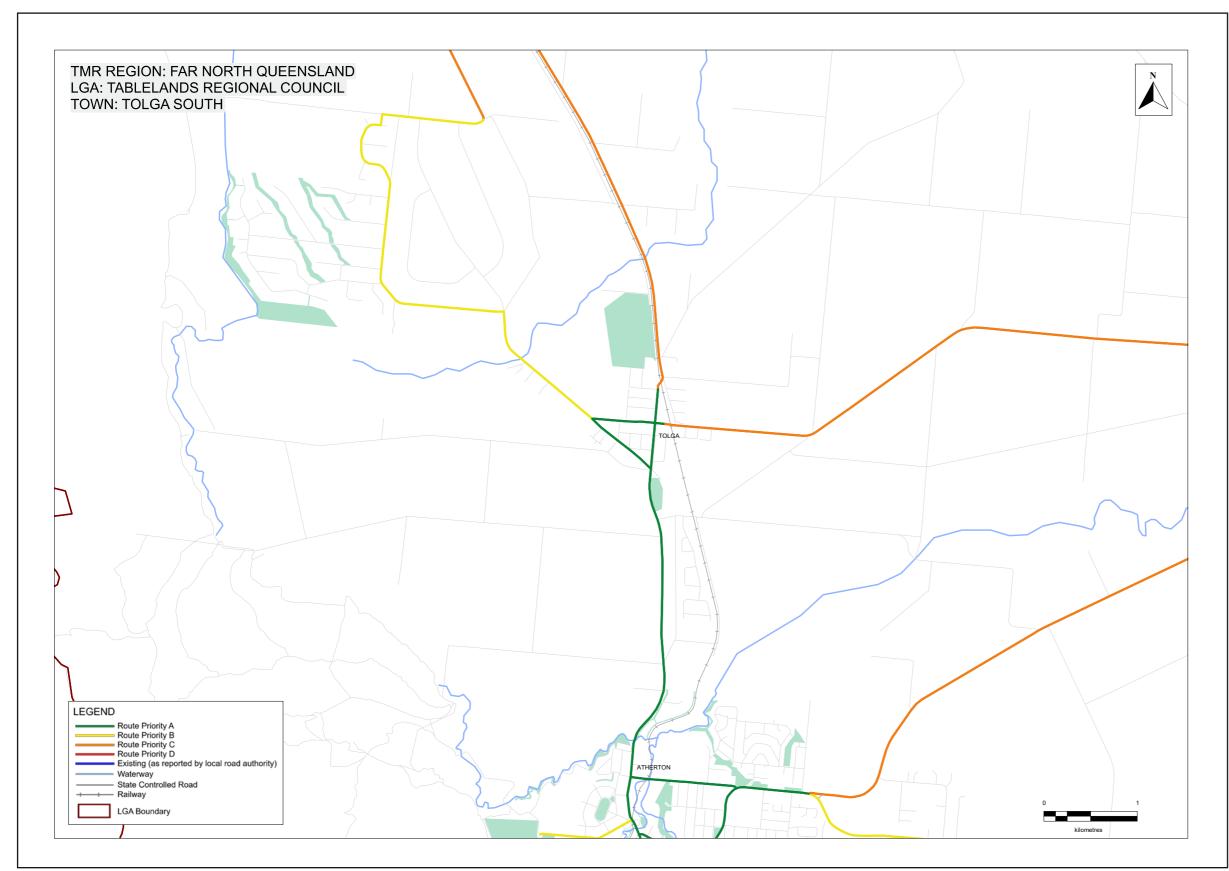
Priority Route Map 25

Far North Queensland Principal Cycle Network

The routes shown are indicative and exist to guide further planning that will determine the precise routes and design of cycle facilities.



Tablelands Regional Council – Tolga South



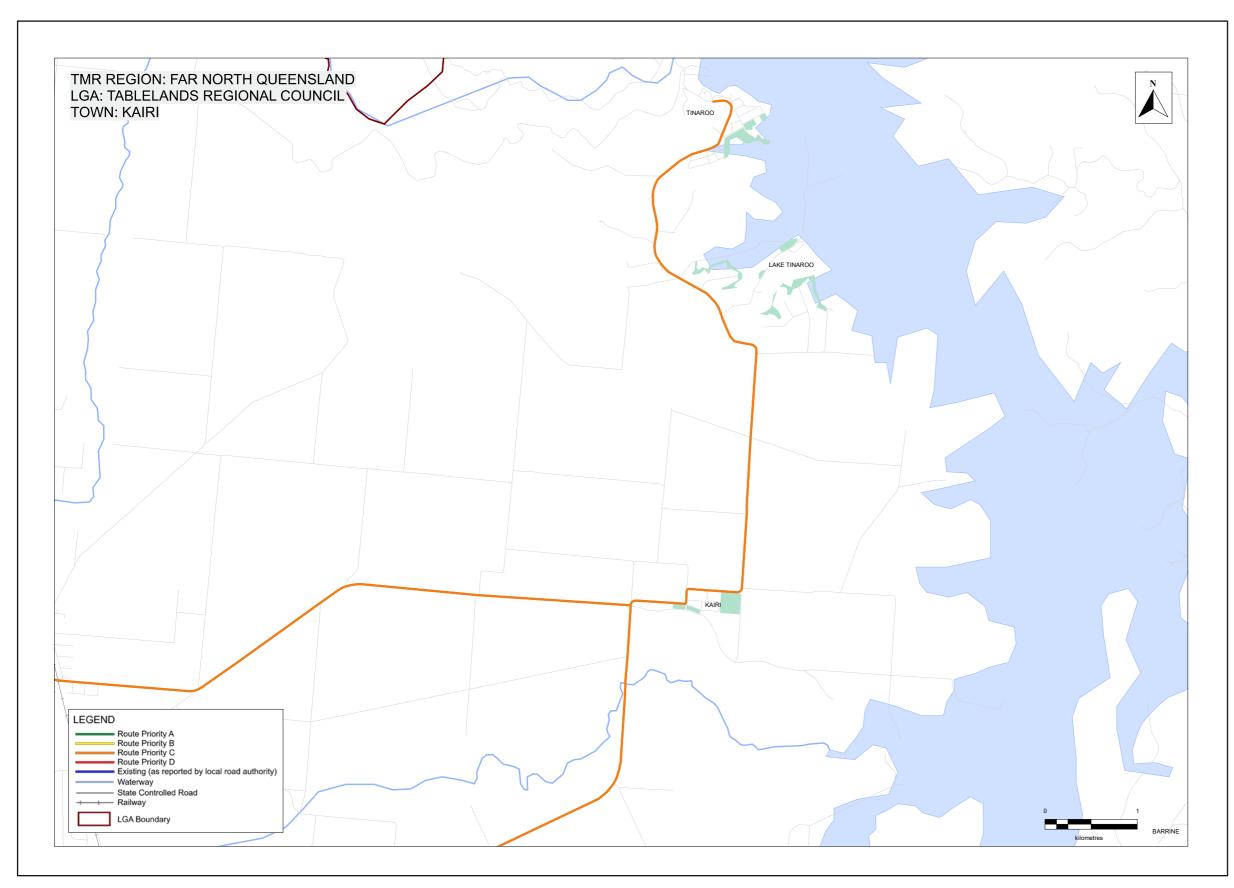
Priority Route Map 26

Far North Queensland Principal Cycle Network

The routes shown are indicative and exist to guide further planning that will determine the precise routes and design of cycle facilities.



Tablelands Regional Council – Kairi



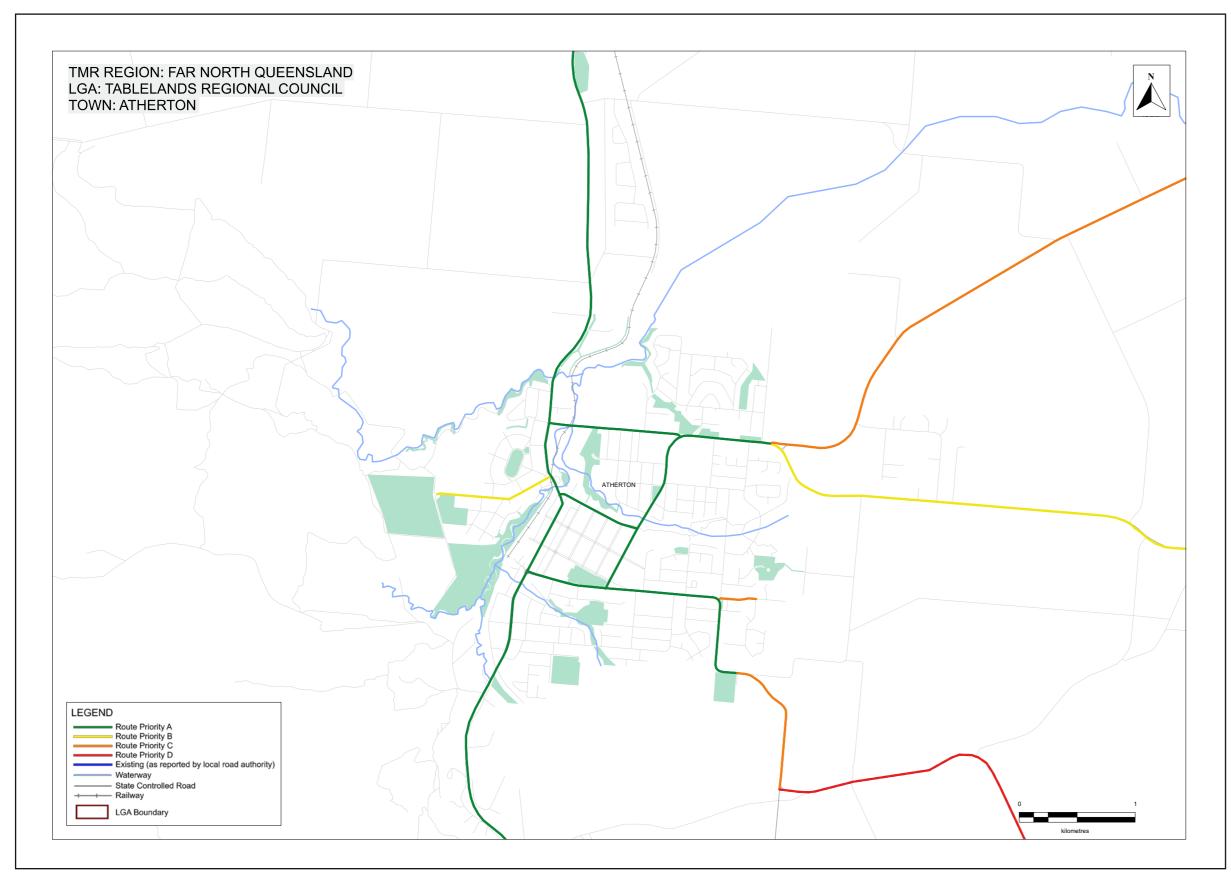
Priority Route Map 27

Far North Queensland Principal Cycle Network

The routes shown are indicative and exist to guide further planning that will determine the precise routes and design of cycle facilities.



Tablelands Regional Council – Atherton



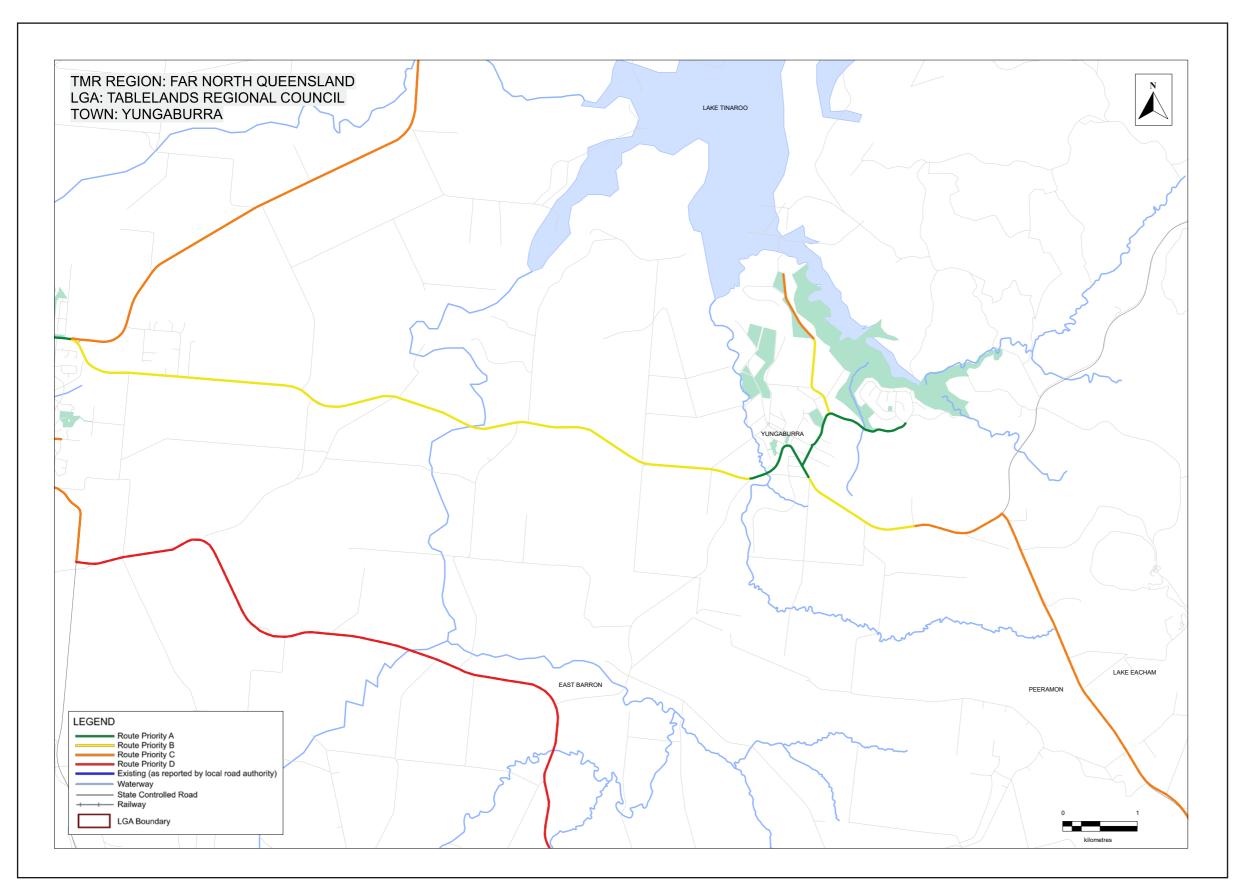
Priority Route Map 28

Far North Queensland Principal Cycle Network

The routes shown are indicative and exist to guide further planning that will determine the precise routes and design of cycle facilities.



Tablelands Regional Council – Yungaburra



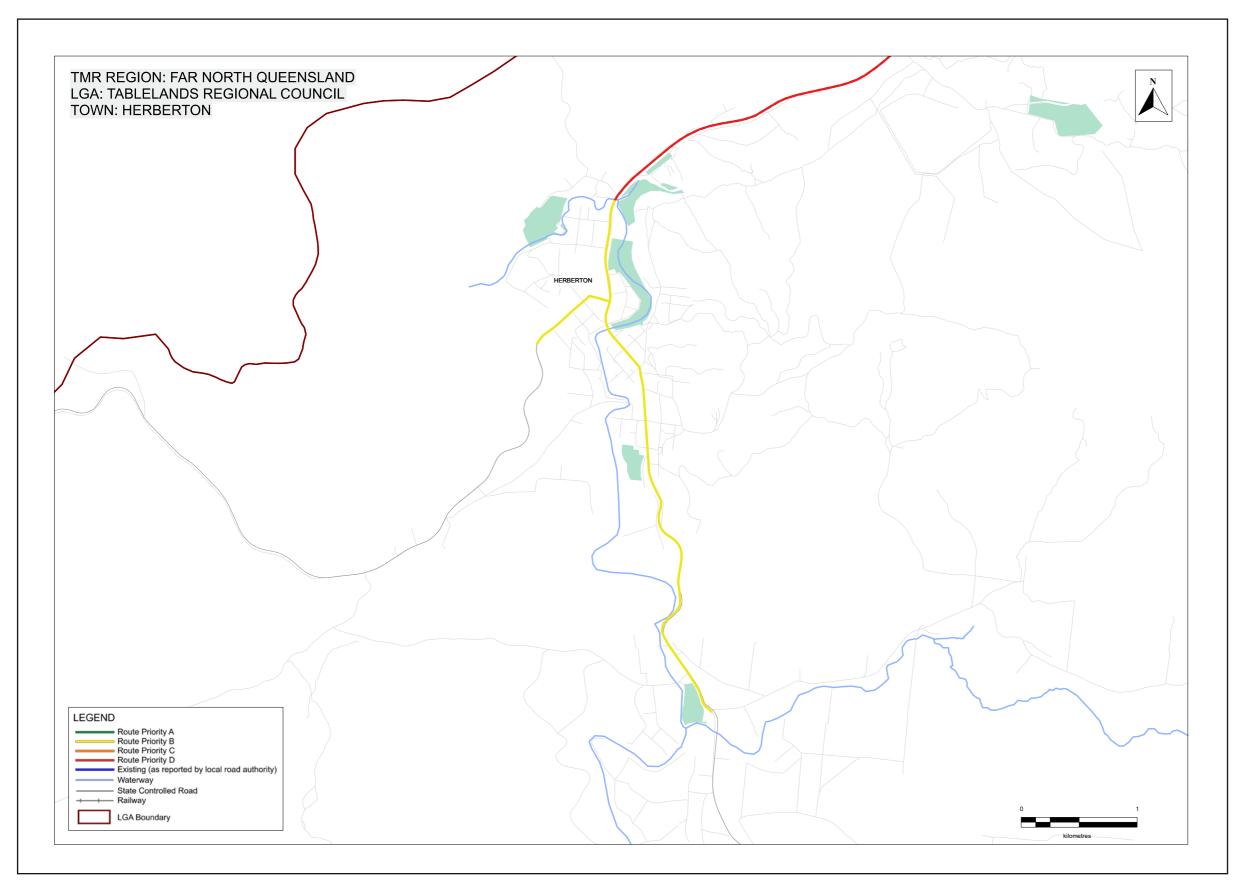
Priority Route Map 29

Far North Queensland Principal Cycle Network

The routes shown are indicative and exist to guide further planning that will determine the precise routes and design of cycle facilities.



Tablelands Regional Council – Herberton



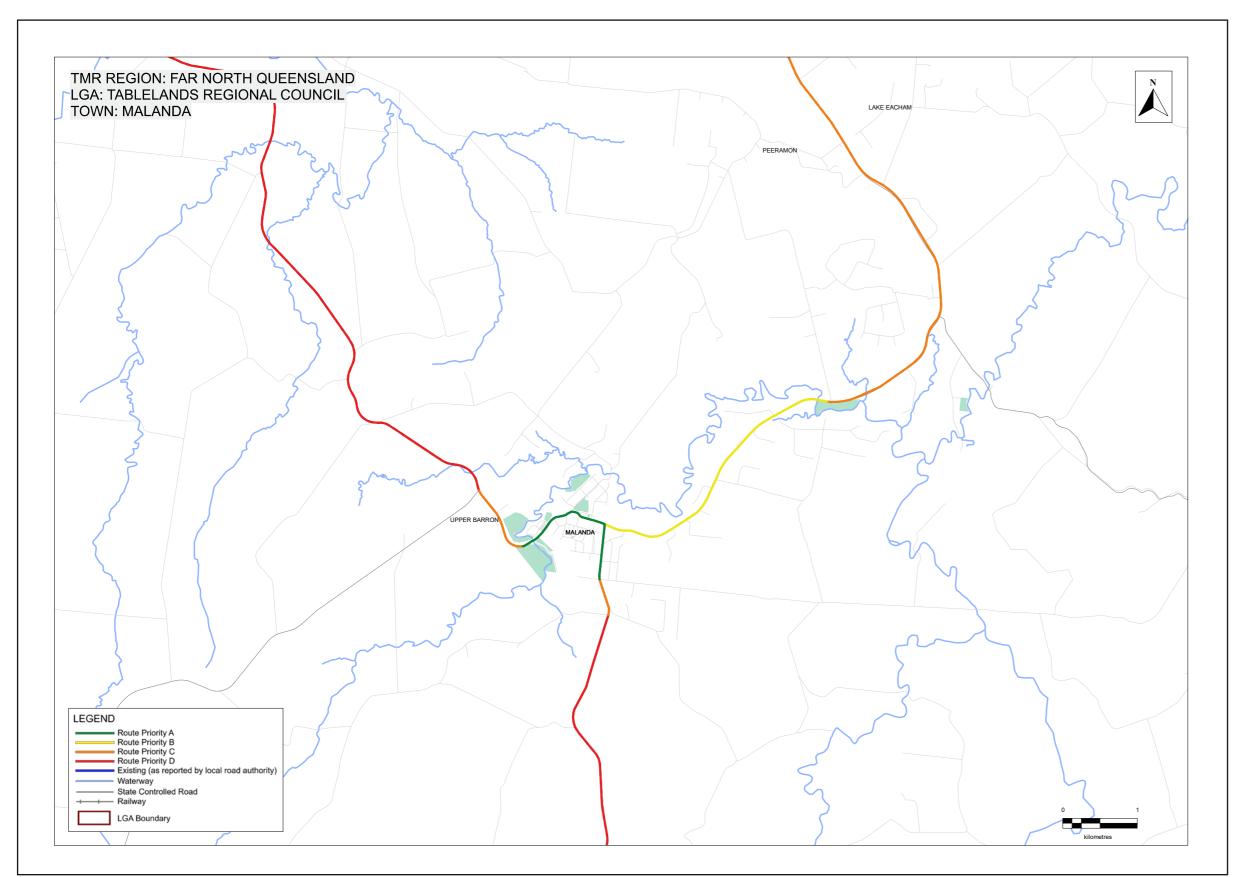
Priority Route Map 30

Far North Queensland Principal Cycle Network

The routes shown are indicative and exist to guide further planning that will determine the precise routes and design of cycle facilities.



Tablelands Regional Council – Malanda



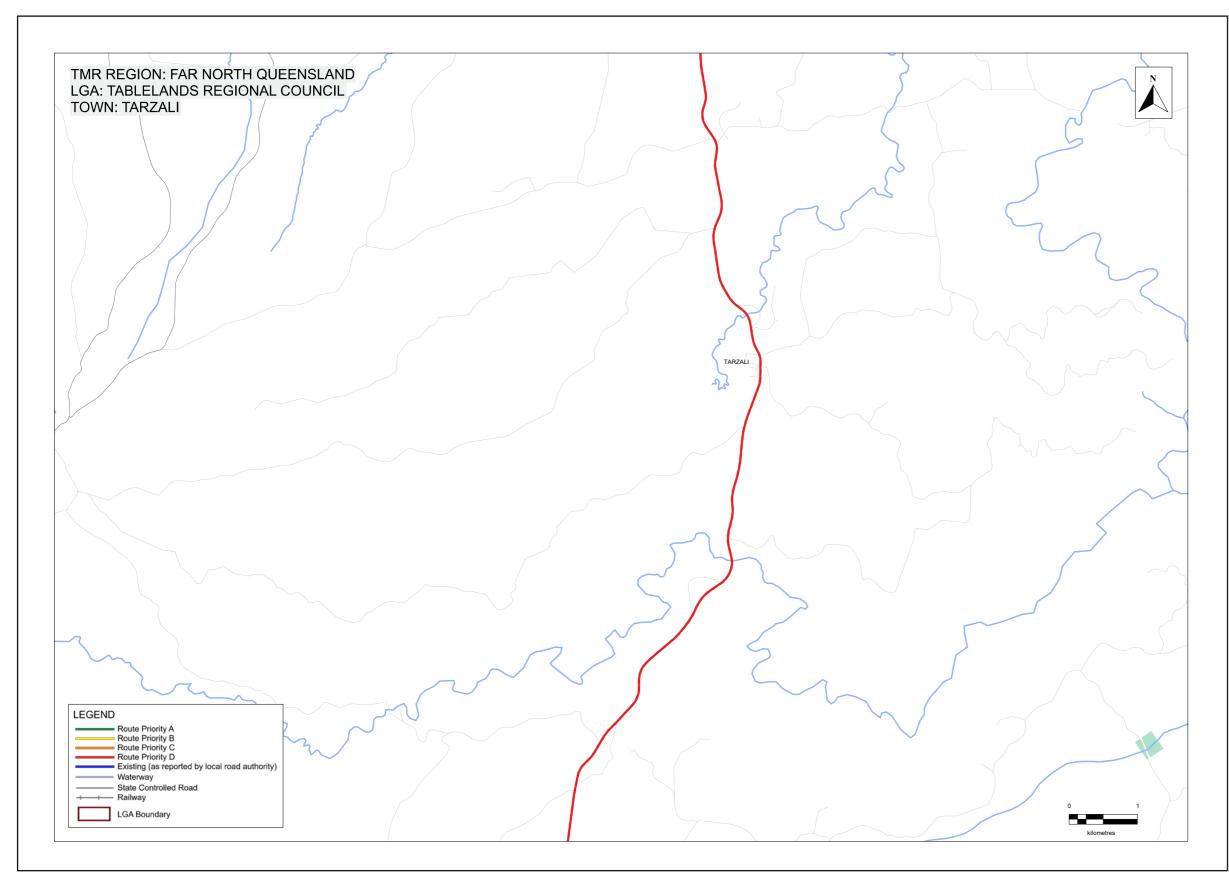
Priority Route Map 31

Far North Queensland Principal Cycle Network

The routes shown are indicative and exist to guide further planning that will determine the precise routes and design of cycle facilities.



Tablelands Regional Council – Tarzali



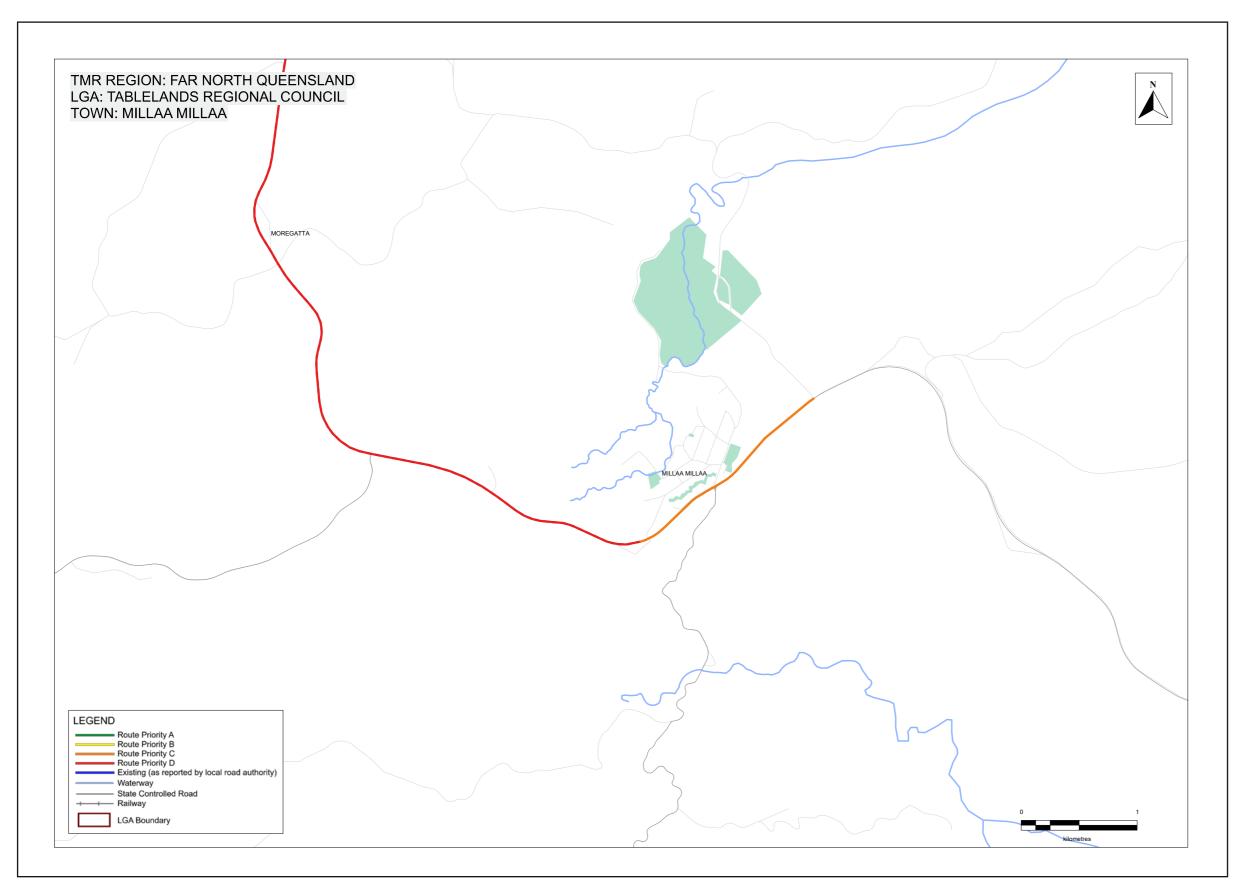
Priority Route Map 32

Far North Queensland Principal Cycle Network

The routes shown are indicative and exist to guide further planning that will determine the precise routes and design of cycle facilities.



Tablelands Regional Council – Millaa Millaa



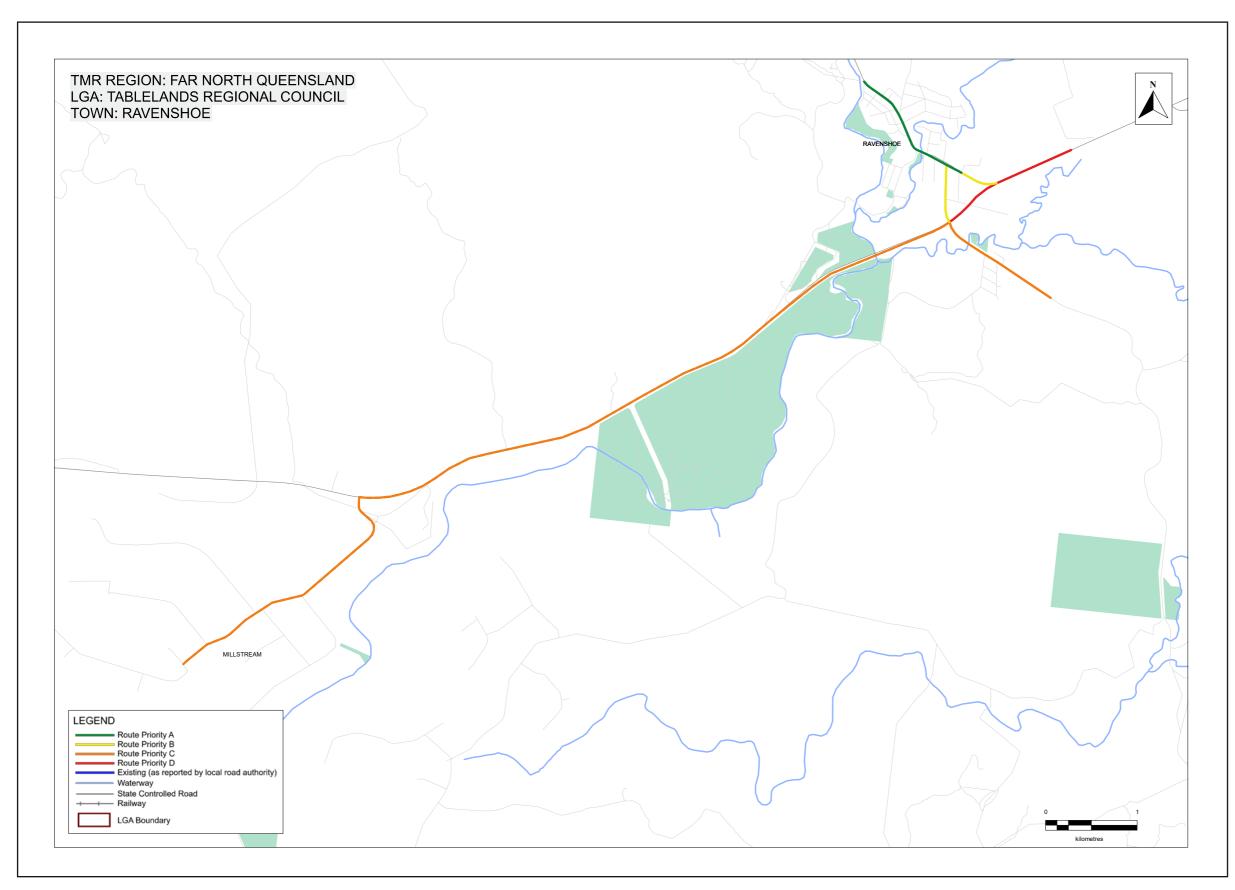
Priority Route Map 33

Far North Queensland Principal Cycle Network

The routes shown are indicative and exist to guide further planning that will determine the precise routes and design of cycle facilities.



Tablelands Regional Council – Ravenshoe



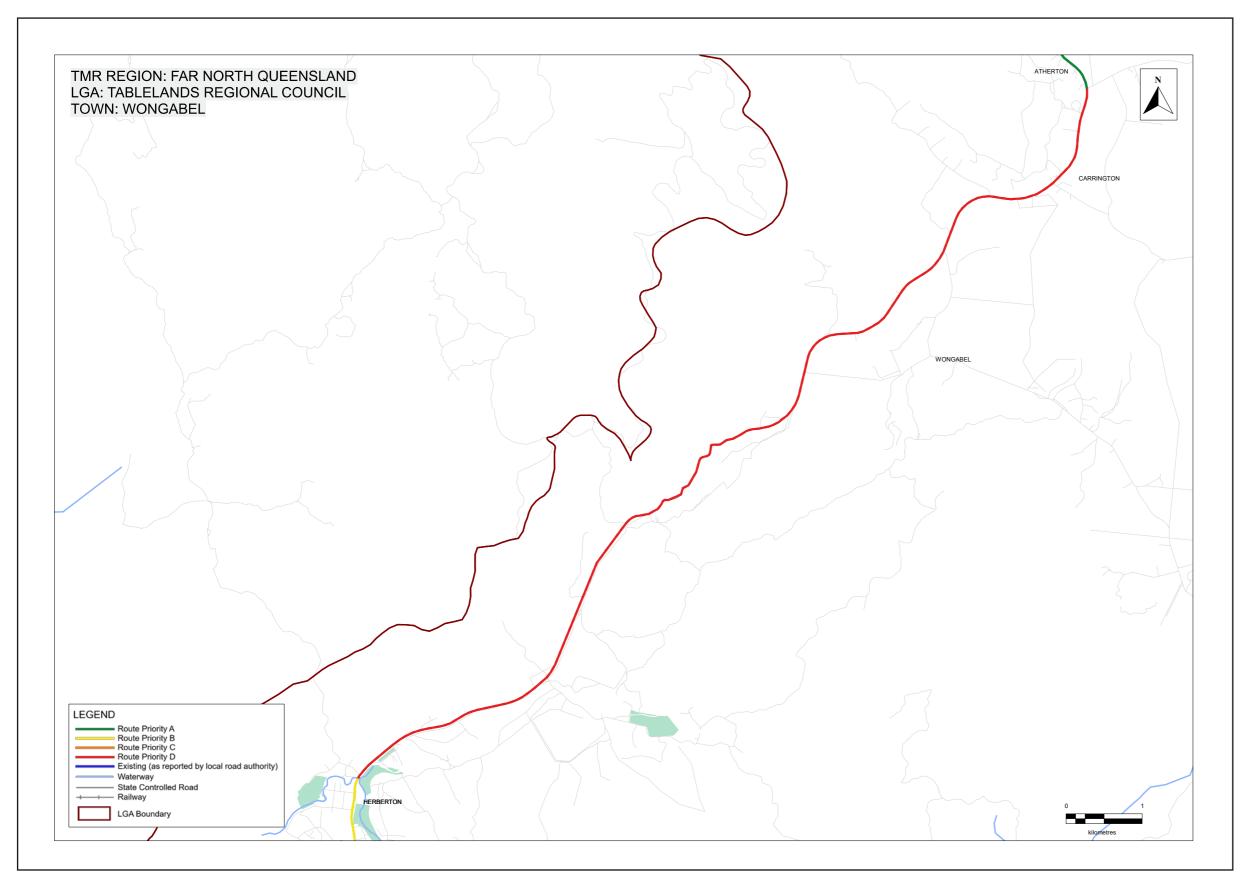
Priority Route Map 34

Far North Queensland Principal Cycle Network

The routes shown are indicative and exist to guide further planning that will determine the precise routes and design of cycle facilities.



Tablelands Regional Council – Wongabel



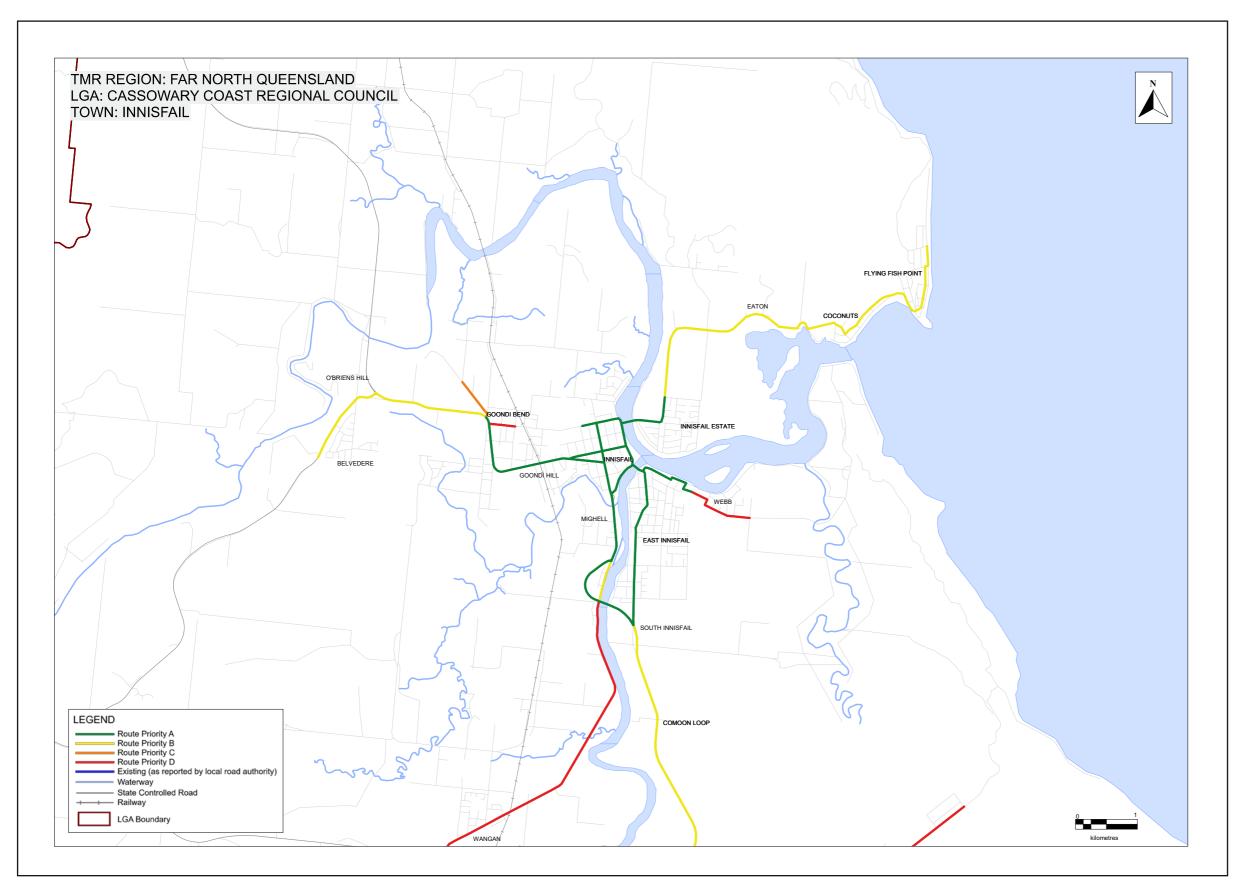
Priority Route Map 35

Far North Queensland Principal Cycle Network

The routes shown are indicative and exist to guide further planning that will determine the precise routes and design of cycle facilities.



Cassowary Coast Regional Council – Innisfail



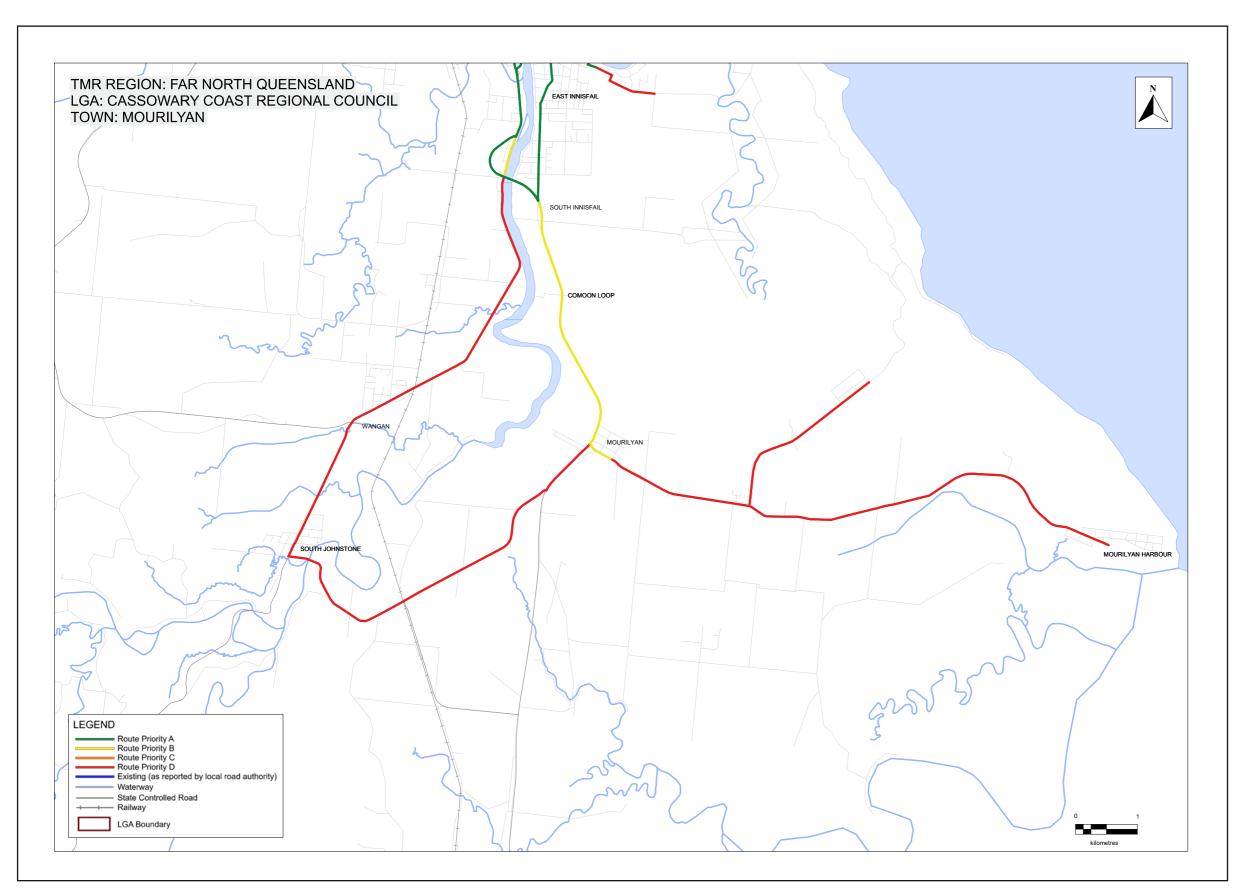
Priority Route Map 36

Far North Queensland Principal Cycle Network

The routes shown are indicative and exist to guide further planning that will determine the precise routes and design of cycle facilities.



Cassowary Coast Regional Council – Mourilyan



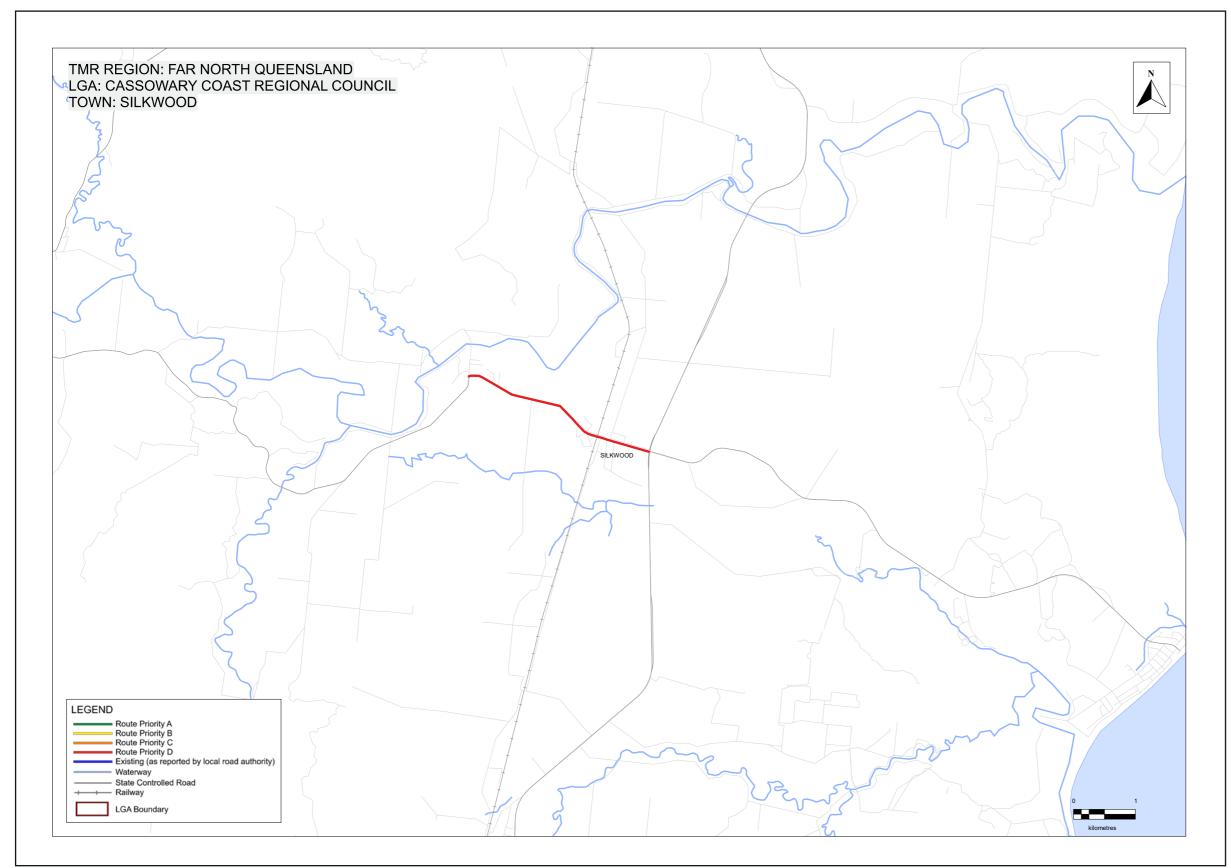
Priority Route Map 37

Far North Queensland Principal Cycle Network

The routes shown are indicative and exist to guide further planning that will determine the precise routes and design of cycle facilities.



Cassowary Coast Regional Council – Silkwood



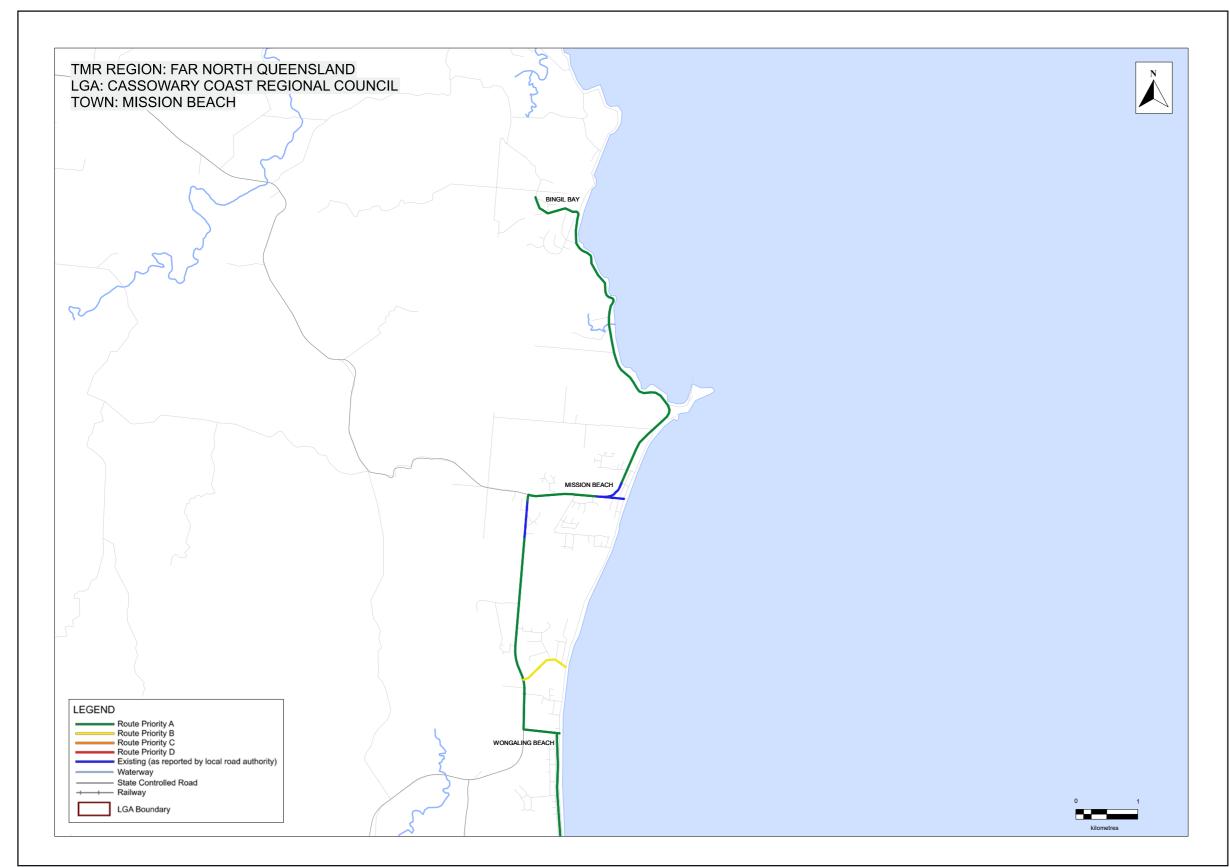
Priority Route Map 38

Far North Queensland Principal Cycle Network

The routes shown are indicative and exist to guide further planning that will determine the precise routes and design of cycle facilities.



Cassowary Coast Regional Council – Mission Beach



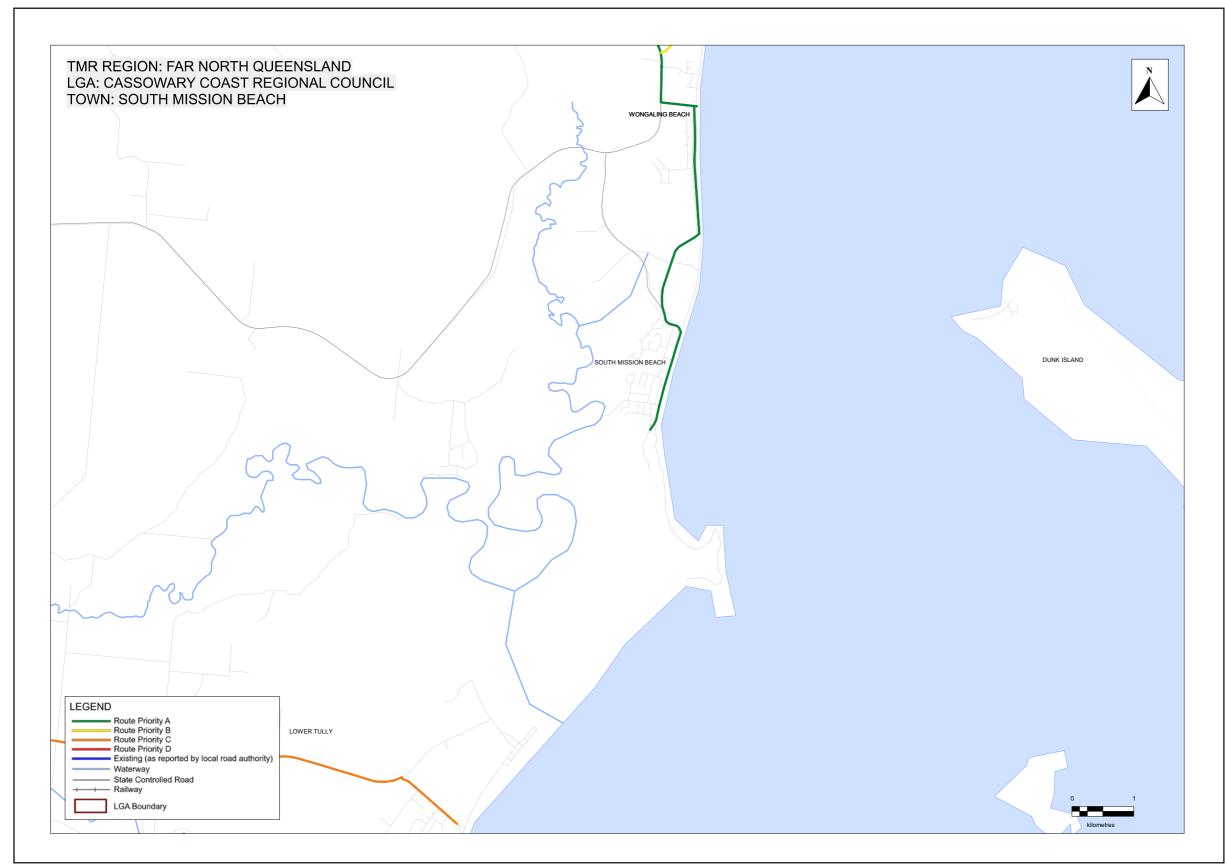
Priority Route Map 39

Far North Queensland Principal Cycle Network

The routes shown are indicative and exist to guide further planning that will determine the precise routes and design of cycle facilities.



Cassowary Coast Regional Council – South Mission Beach



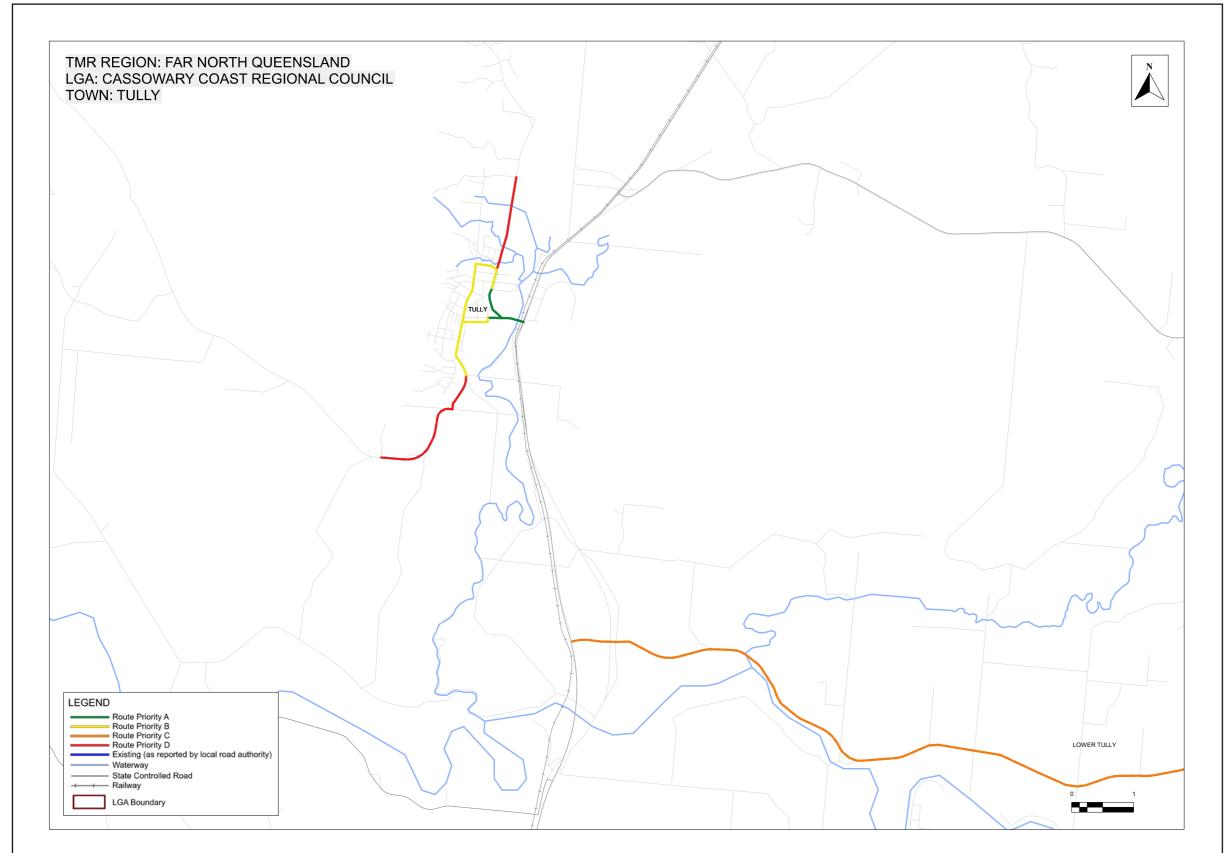
Priority Route Map 40

Far North Queensland Principal Cycle Network

The routes shown are indicative and exist to guide further planning that will determine the precise routes and design of cycle facilities.



Cassowary Coast Regional Council – Tully



Priority Route Map 41

Far North Queensland Principal Cycle Network

The routes shown are indicative and exist to guide further planning that will determine the precise routes and design of cycle facilities.



Cassowary Coast Regional Council - Cardwell



Priority Route Map 42

Far North Queensland Principal Cycle Network

The routes shown are indicative and exist to guide further planning that will determine the precise routes and design of cycle facilities.

